



### **Mediterranean Marine Science**

Vol. 21, 2020



## New records of rare species in the Mediterranean Sea (October 2020)

BO MARZIA Department for the Earth,

Environment and Life Sciences, University of Genoa, Corso Europa, 26,

16132, Genoa, Italy

AL MABRUK SARA Zoology Department, Faculty

of Science, Omar Al-Mukhtar

University-Bayda, Libya
BALISTRERI PAOLO
Bio&Tec Società

Cooperativa, Via Marinella

33/b, 91023 Trapani, Italy

BARICHE MICHELE Department of Biology,

American University of Beirut, PO Box 11-0236, Beirut 1107 2020, Lebanon

BATJAKAS IOANNIS Department of Marine

Sciences, School of the Environment, University of the Aegean, University Hill, Mytilene, Lesvos Island,

81100, Greece

BETTI FEDERICO Department for the Earth,

Environment and Life Sciences, University of Genoa, Corso Europa, 26,

16132, Genoa, Italy

BILAN MERI Department of Biological and

Environmental Sciences and Technologies, University of

Salento, Via Lecce-Monteroni, 73100 Lecce,

Italy

CANESE SIMONEPIETRO Zoological Station Anton

Dohrn, Via Po' 25c 00189

Rome, Italy

CATTANEO-VIETTI Department for the Earth, RICCARDO Environment and Life

Sciences, University of Genoa, Corso Europa, 26,

16132, Genoa, Italy

CORSINI-FOKA MARIA Institute of Oceanography,

Hydrobiological Station of Rhodes, Hellenic Centre for Marine Research, Cos

Marine Ecology, Stazione Zoologica Anton Dohrn, Villa Comunale, I-80121 Napoli, Italy & Department of Geosciences, University of Malta, Msida MSD 2080 Malta **DEIDUN ALAN** Department of Geosciences. University of Malta, Msida MSD 2080 Malta **DULČIĆ JAKOV** Institute of Oceanography and Fisheries, Šetalište Ivana Meštrovića 63, 21000 Split, Croatia GRINYÓ JORDI Institut de Ciències del Mar (ICM-CSIC), Passeig Marítim de la Barceloneta 37-49, 08003 Barcelona, Spain KAMPOURIS THODOROS Department of Marine Sciences, School of the Environment, University of the Aegean, University Hill, Mytilene, Lesvos Island, 81100, Greece KETSILIS-RINIS VLASIS Department of Biology, University of Patras, GR26504, Rio, Patras, Greece KOUSTENI VASILIKI Department of Ecology. Faculty of Science, Charles University, Viničná 7, 12844, Prague, Czech Republic & Department of Zoology-Marine Biology, Faculty of Biology, National and Kapodistrian University of Athens, **KOUTSIDI MARTHA** Institute of Marine Biological Resources and Inland waters, Hellenic Centre for Marine Research, Anavyssos, 19013, Attiki, Greece LUBINEVSKY HADAS National Institute of Oceanography, Israel Oceanographic and Limnological Research P.O.B. 8030, Haifa 31080, MAVRUK SINAN Cukurova University, Faculty of Fisheries, 01330, Balcali/Adana, Turkey 19 Put Kotlara 6, 23000 Zadar, Croatia MYTILINEOU CHRYSSI Institute of Marine Biological Resources and Inland waters, Hellenic Centre for Marine, Anavyssos, 19013,

Street, 85100 Rhodes,

Department of Integrative

Greece

**CROCETTA FABIO** 

Attiki, Greece

PETANI ALEN Put Kotlara 6, 23000 Zadar,

Croatia

PUIG PERE Institut de Ciències del Mar

(ICM-CSIC), Passeig Marítim de la Barceloneta 37-49, 08003 Barcelona,

Spain

SALOMIDI MARIA Institute of Oceanography,

Hellenic Centre for Marine Research, Anavyssos, 19013, Attiki, Greece

SBRAGAGLIA VALERIO Department of Marine

Renewable Resources, Marine Science Institute, 08003 Barcelona, Spain Institute of Marine Biologic

SMITH CHRISTOPHER Institute of Marine Biological

Resources and Inland Waters, Hellenic Centre for Marine Research, Heraklion,

Crete, Greece

STERN NIR National Institute of

Oceanography, Israel Oceanographic and Limnological Research P.O.B. 8030, Haifa 31080,

Israel

TOMA MARGHERITA Department for the Earth,

Environment and Life Sciences, University of Genoa, Corso Europa, 26,

16132, Genoa, Italy

TSIAMIS KONSTANTINOS Institute of Oceanography,

Hellenic Centre for Marine Research, Anavyssos 19013, Attiki, Greece

ZAVA BRUNO Wilderness studi ambientali,

via Cruillas 27, 90146 Palermo, Italy & Museo Civico di Storia Naturale, via degli Studi 9, 97013 Comiso

(RG), Italy

GEROVASILEIOU VASILIS Institute of Marine Biological

Resources and Inland Waters & Institute of Marine Biology, Biotechnology and Aquaculture, Hellenic Centre for Marine Research,

Heraklion, Crete, Greece

https://doi.org/10.12681/mms.23674

Copyright © 2020 Mediterranean Marine Science



To cite this article:

BO, M., AL MABRUK, S., BALISTRERI, P., BARICHE, M., BATJAKAS, I., BETTI, F., BILAN, M., CANESE, S., CATTANEO-VIETTI, R., CORSINI-FOKA, M., CROCETTA, F., DEIDUN, A., DULČIĆ, J., GRINYÓ, J., KAMPOURIS, T., KETSILIS-RINIS, V., KOUSTENI, V., KOUTSIDI, M., LUBINEVSKY, H., MAVRUK, S., MYTILINEOU, C., PETANI, A., PUIG, P., SALOMIDI, M., SBRAGAGLIA, V., SMITH, C., STERN, N., TOMA, M., TSIAMIS, K., ZAVA, B., & GEROVASILEIOU, V. (2020). New records of rare species in the Mediterranean Sea (October 2020). *Mediterranean Marine Science*, *21*(3), 608-630. doi:https://doi.org/10.12681/mms.23674

Mediterranean Marine Science
Indexed in WoS (Web of Science, ISI Thomson) and SCOPUS
The journal is available on line at http://www.medit-mar-sc.net
DOI: https://doi.org/10.12681/mms.23674

### New records of rare species in the Mediterranean Sea (October 2020)

Marzia BO¹, Sara A.A. AL MABRUK², Paolo BALISTRERI³, Michel BARICHE⁴, Ioannis E. BATJAKAS⁵, Federico BETTI¹, Meri BILAN⁶, Simonepietro CANESE⁻, Riccardo CATTANEO-VIETTI¹, Maria CORSINI-FOKA՞8, Fabio CROCETTA՞9, Alan DEIDUN¹⁰, Jakov DULČIù¹, Jordi GRINYÓ¹², Thodoros E. KAMPOURIS⁵, Vlasis KETSILIS-RINIS¹³, Vasiliki KOUSTENI¹⁴.¹⁵, Martha KOUTSIDI¹⁶, Hadas LUBINEVSKY¹⁷, Sinan MAVRUK¹³, Chryssi MYTILINEOU¹⁶, Alen PETANI¹ゥ, Pere PUIG¹², Maria SALOMIDI²⁰, Valerio SBRAGAGLIA¹², Christopher J. SMITH²¹, Nir STERN¹७, Margherita TOMA¹, Konstantinos TSIAMIS²⁰, Bruno ZAVA²².²² and Vasilis GEROVASILEIOU²¹.²⁴

```
    Department for the Earth, Environment and Life Sciences, University of Genoa, Corso Europa, 26, 16132, Genoa, Italy
    Zoology Department, Faculty of Science, Omar Al-Mukhtar University-Bayda, Libya
    Bio&Tee Società Cooperativa, Via Marinella 33/b, 91023 Trapani, Italy
```

<sup>4</sup> Department of Biology, American University of Beirut, PO Box 11-0236, Beirut 1107 2020, Lebanon

<sup>7</sup> Zoological Station Anton Dohrn, Via Po' 25c 00189 Rome, Italy

### Abstract

This Collective Article presents information about 21 taxa belonging to seven Phyla (one Ochrophyta, one Porifera, three Cnidaria, two Arthropoda, three Mollusca, one Echinodermata, and ten Chordata) and extending from the western Mediterranean Sea to the Levantine Sea. The new records were reported from nine countries as follows: Spain: first records of three deep-sea species from the Blanes Canyon along the Catalan margin, namely the gorgonian Placogorgia coronata, the bivalve Acesta excavata, and the Azores rockling Gaidropsarus granti; Italy: first record of the mesopsammic nudibranch Embletonia pulchra from Ligurian shallow-waters; first record of the deep-sea carnivorous sponge Lycopodina hypogea from the north-central Tyrrhenian Sea, living in dense clusters over dead black corals; new records of the Portuguese man o' war Physalia physalis from Sardinian and Sicilian waters; first Italian record of the large asteroid Coronaster briareus from the Ionian Sea; first record of the white grouper Epinephelus aeneus in the northernmost point of the Adriatic Sea; Croatia: first record of the gastropod Haliotis mykonosensis for the Adriatic Sea; Malta: new sightings of Physalia physalis from Maltese waters; Libya: first record of the sand crab Albunea carabus from two localities along the Libyan coast; Greece: first records of the deep-sea black coral Parantipathes larix from the eastern Mediterranean Sea; first verified record of the agujon needlefish Tylosurus imperialis in the Hellenic Ionian Sea; first confirmed record of the brown algae Treptacantha squarrosa in the eastern Mediterranean Sea; new records of three deep-sea fish

<sup>&</sup>lt;sup>5</sup> Department of Marine Sciences, School of the Environment, University of the Aegean, University Hill, Mytilene, Lesvos Island, 81100, Greece

<sup>&</sup>lt;sup>6</sup> Department of Biological and Environmental Sciences and Technologies, University of Salento, Via Lecce-Monteroni, 73100 Lecce, Italy

<sup>8</sup> Institute of Oceanography, Hydrobiological Station of Rhodes, Hellenic Centre for Marine Research, Cos Street, 85100 Rhodes, Greece

<sup>&</sup>lt;sup>9</sup> Department of Integrative Marine Ecology, Stazione Zoologica Anton Dohrn, Villa Comunale, I-80121 Napoli, Italy
<sup>10</sup> Department of Geosciences, University of Malta, Msida MSD 2080 Malta

<sup>&</sup>lt;sup>11</sup> Institute of Oceanography and Fisheries, Šetalište Ivana Meštrovića 63, 21000 Split, Croatia

<sup>&</sup>lt;sup>12</sup> Institut de Ciències del Mar (ICM-CSIC), Passeig Marítim de la Barceloneta 37-49, 08003 Barcelona, Spain

<sup>&</sup>lt;sup>13</sup> Department of Biology, University of Patras, GR26504, Rio, Patras, Greece
<sup>14</sup> Department of Ecology, Faculty of Science, Charles University, Viničná 7, 12844, Prague, Czech Republic

Department of Zoology-Marine Biology, Faculty of Biology, National and Kapodistrian University of Athens, Panepistimiopolis, Athens, Greece

<sup>&</sup>lt;sup>16</sup> Institute of Marine Biological Resources and Inland waters, Hellenic Centre for Marine Research, 46.7 km Athens Sounio, 19013, Anavyssos, Attiki, Greece

<sup>&</sup>lt;sup>17</sup> National Institute of Oceanography, Israel Oceanographic and Limnological Research P.O.B. 8030, Haifa 31080, Israel
<sup>18</sup> Cukurova University, Faculty of Fisheries, 01330, Balcali/Adana Turkey

<sup>&</sup>lt;sup>18</sup> Cukurova University, Faculty of Fisheries, 01330, Balcali/Adana, Turkey
<sup>19</sup> Put Kotlara 6, 23000 Zadar, Croatia

<sup>&</sup>lt;sup>20</sup> Institute of Oceanography, Hellenic Centre for Marine Research, Anavyssos 19013, Attica, Greece

<sup>&</sup>lt;sup>21</sup> Institute of Marine Biological Resources and Inland Waters, Hellenic Centre for Marine Research, Heraklion, Crete, Greece
<sup>22</sup> Wilderness studi ambientali, via Cruillas 27, 90146 Palermo, Italy

<sup>&</sup>lt;sup>23</sup> Museo Civico di Storia Naturale, via degli Studi 9, 97013 Comiso (RG), Italy

<sup>&</sup>lt;sup>24</sup> Institute of Marine Biology, Biotechnology and Aquaculture, Hellenic Centre for Marine Research, Heraklion, Crete, Greece

species from the Aegean Sea, namely the bluntnose sixgill shark *Hexanchus griseus*, the Atlantic pomfret *Brama brama*, and the rudderfish *Centrolophus niger*; new record of the tripletail *Lobotes surinamensis* from Lesvos Island; new record of the shrimp *Brachycarpus biunguiculatus* from the gut content of the non-indigenous lionfish *Pterois miles*; **Turkey:** new record of the imperial blackfish *Schedophilus ovalis* from Turkish waters; **Lebanon:** first record of the slender sunfish *Ranzania laevis*, stranded along the Lebanese coast; **Israel:** new record, after about 60 years from the last catch, of the spotted dragonet *Callionymus maculatus*.

#### Introduction

The Mediterranean Sea represents one of the best studied basins in the world, with some biological information available since historical times. Despite this, the biodiversity inventory, as well as the knowledge on the geographical and bathymetrical distribution of the organisms, and the functioning of its ecosystems is still incomplete (e.g. Coll et al., 2010: Naravanaswamy et al., 2013: Levin et al., 2014; Gerovasileiou et al., 2015). In addition, due to climate changes, the Mediterranean Sea is warming faster than any other region in the world with evident modifications in the community structure and taxa composition (e.g. Durrieu de Madron et al., 2011; Cattaneo-Vietti, 2018; Bianchi et al., 2019). Certainly, the stabilization of alien species represents one of the main effects of global warming (Galil & Zenetos, 2002; Raitsos et al., 2010), but also autochthonous thermophilous species, favoured by the increasing water temperature, are extending northward their geographical areas of distribution, affecting the local communities (Cattaneo-Vietti, 2018; Bianchi et al., 2019; Sbragaglia et al., 2020).

Therefore, in this rapidly-changing scenario, the verified and georeferenced records of marine species, completed with up-to-date ecological information (e.g. depth, habitat, feeding, and functional traits), are of crucial importance to better understand the evolution of the ecosystems, to monitor and predict the effects of climate change on the benthic and pelagic domains, to evaluate

the effects of direct and indirect anthropic impacts, and overall to support management plans aimed at the conservation of the marine environment (Bianchi & Morri, 2000; Narayanaswamy *et al.*, 2013; Levin *et al.*, 2014). Despite their importance, these sporadic records are only seldom reported in scientific literature, particularly for rare or rarely encountered species.

The present paper aims to fill gaps and collect unpublished records of rare organisms from the whole Mediterranean Sea. Records are presented by major geographical zones, from west to east, arranged in corresponding sub-chapters. The approximate location of species occurrence records is illustrated in Figure 1 and the corresponding information (i.e. Phylum, sub-chapter, country, location, and location number on map) is presented in Table 1. Overall, 21 species, belonging to seven different phyla are here reported. The species are recorded from the sea surface to bathyal depths (0-1094 m), and from latitudes ranging from 2.84° E to 35.10° E, thus covering a large portion of the Mediterranean basin.

While fishing activities still represent a good way to observe and record rare marine organisms, it is noteworthy that six contributions in this Collective Article come from investigations with Remotely Operated Vehicles (ROVs). This relatively new technology is getting more and more efficient and affordable, and is employed by an increasing number of expeditions targeting the mesophotic zone (approximatively 40-200 m depth) and the deep-sea (>200 m), which historically represent two

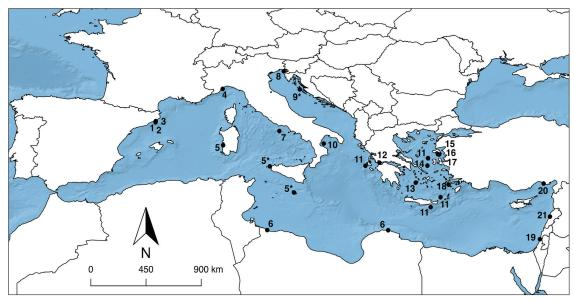


Fig. 1: Location of species records in the Mediterranean Sea presented in "New records of rare species in the Mediterranean Sea (October 2020)". Numbers of locations are given in Table 1. [\* refers to multiple records of the species in the area]

**Table 1.** Information about species records by phylum. Sub-chapters (SC), basin (WMED – West Mediterranean Sea, CMED – Central Mediterranean Sea, ADRIA – Adriatic Sea, and EMED – Eastern Mediterranean Sea), location, country, and location number as in Figure 1 (LN). [\* refers to multiple records of the species in the area].

Taxon	SC	Basin	Location	Country	LN
Phylum Ochrophyta	4.2	EMED	MCL. T.L. J	C	12
Treptacantha squarrosa	4.3	EMED	Milos Island	Greece	13
Phylum Porifera					
Lycopodina hypogea	1.5	WMED	Pontine Archipelago	Italy	7
Phylum Cnidaria					
Physalia physalis	2.1	CMED/WMED	Malta, Aegadian Islands, West Sardinia	Malta, Italy	5*
Placogorgia coronata	1.2	WMED	Blanes Canyon	Spain	2
Parantipathes larix	4.1	EMED/CMED	From southwestern Chios Island to Kefalonia Island	Greece	11*
Phylum Arthropoda					
Brachycarpus biunguiculatus	4.5	EMED	Nisyros Island	Greece	18
Albunea carabus	2.2	CMED	Zuwarah, Ra's Al Hilal	Libya	6*
Phylum Mollusca					
Haliotis mykonosensis	3.2	ADRIA	Croatian islands	Croatia	9*
Embletonia pulchra	1.4	WMED	Noli Cape	Italy	4
Acesta excavata	1.1	WMED	Blanes Canyon	Spain	1
Phylum Echinodermata					
Coronaster briareus	2.3	CMED	Amendolara Bank	Italy	10
Phylum Chordata					
Hexanchus griseus	4.4	EMED	Psara Island	Greece	14
Brama brama	4.5	EMED	Lesvos Island	Greece	15
Callionymus maculatus	4.7	EMED	Central Israeli coast	Israel	19
Centrolophus niger	4.5	EMED	Lesvos Island	Greece	17
Epinephelus aeneus	3.1	ADRIA	Trieste Gulf	Italy	8
Gaidropsarus granti	1.3	WMED	Blanes Canyon	Spain	3
Lobotes surinamensis	4.5	EMED	Lesvos Island	Greece	16
Ranzania laevis	4.6	EMED	Tabarja	Lebanon	21
Schedophilus ovalis	4.6	EMED	Off Seyhan River	Turkey	20
Tylosurus imperialis	2.4	CMED	Patraikos Gulf	Greece	12

poorly known realms (Cerrano et al., 2010; Danovaro et al., 2010, 2014, 2017; Sinniger et al., 2016; Gori et al., 2017). ROVs allow the observation, via photographs and video-footages, of living organisms in their environment; these investigations are extremely valuable, because they may in some cases help the identification of otherwise difficult to preserve organisms, and allow observations of different ecological traits of the species, such as their habitat, habitus, coloration, behaviour, eventual relation with preys or predators, and so on (Chimienti et al., 2019a). Observations made by SCUBA divers, and records obtained from citizen science programs, complete the list of new records of rare species from the Mediterranean Sea.

The westernmost records come from the Blanes Canyon, in front of the Catalan coast, where ROV explorations allowed the first sightings for the area of rare bathyal fauna, including the Azorean rockling, *Gaidropsarus granti* (Regan, 1903), obtaining *in vivo* pictures and important information about its habitat preferences, associated to deep coral communities. In the same area, several colonies of the rare gorgonian *Placogorgia coronata* Carpine & Grasshoff, 1975 were recorded and thanks to a collected sample it was possible to confirm the identification of this plexaurid alcyonacean. Finally, the bivalve *Acesta excavata* (Fabricius, 1779) was recorded at 1094 m depth, representing the deepest record of this species for the entire Mediterranean basin.

The *in-situ* observation by SCUBA diving of the rarely recorded mesopsammic nudibranch *Embletonia pul-chra* (Alder & Hancock, 1844), for the first time reported from the Ligurian Sea, allowed to obtain putative information on its diet and its life cycle. In addition, the ROV

record of one of the densest populations known so far of the carnivorous sponge *Lycopodina hypogea* (Vacelet & Boury-Esnault, 1996) extended its known distribution to the north-central Tyrrhenian Sea, revealing information about its use of secondary substrata and sexual reproduction. Finally, the rarely observed Atlantic seastar *Coronaster briareus* (Verrill, 1882) was photographed by ROV in the Ionian Sea at 185 m depth, representing the first record of this deep species for the Italian coasts. This new record suggests a widespread southern distribution of this species in the Mediterranean Sea.

Two specimens of the sand crab *Albunea carabus* (Linnaeus, 1758) were recorded for the first time in Libyan waters, collected by trammel net and brought to attention by a citizen science program dedicated to the collection of information on indigenous and non-indigenous species in the region. Citizen science also helped in recording the pleustonic hydrozoan *Physalia physalis* (Linnaeus, 1758), well known because of its toxins and sporadically observed in the western Mediterranean Sea; a total of ten new records from Malta, Aegadian Archipelago and Sardinia, are reported here.

Two records come from the Adriatic Sea. The white grouper, *Epinephelus aeneus* (Geoffroy Saint-Hilaire, 1817), is a thermophilous species, which has now reached the northern portion of the Adriatic Sea, traditionally considered one of the coldest areas of the Mediterranean Sea. In fact, a specimen was captured by a spearfisher in front of Trieste. In addition, a large number of specimens of the gastropod *Haliotis mykonosensis* Owen, Hanavan & Hall, 2001 is here reported for the first time in the Adriatic Sea, and in particular along the coasts of six Croatian islands between 2 and 5 m depth.

Many contributions help in better defining the fauna living in Hellenic waters. For instance, the habitat-forming black coral *Parantipathes larix* (Esper, 1788), reported by means of ROV from four different localities, is here firstly recorded in the whole eastern basin at bathyal depths together with other deep benthic fauna, hence largely extending eastward its known distribution.

In addition, four individuals of the agujon needlefish Tylosurus imperialis (Rafinesque, 1810) were collected during a scientific fishing campaign around the Patraikos Gulf, representing the first certain record of this pelagic species in the central Ionian Sea. The collection of the specimens allowed to obtain important morphometric measures and anatomical information. At the same time. direct observations and samples collection allowed to confirm the presence of the shallow-water brown algae Treptacantha squarrosa (De Notaris) Orellana & Sansón 2019 in the eastern Mediterranean Sea, as several individuals were found in the Kanavas port (Milos Island) in 2009, 2019 and 2020. Moreover, a mature male of the endangered bluntnose sixgill shark Hexanchus griseus (Bonnaterre, 1788) was captured by fishermen off Psara Island, in the northeastern Aegean Sea, representing a historical occurrence record from this area. Finally, the mesophotic fishes Brama brama (Bonnaterre, 1788) and Centrolophus niger (Gmelin, 1789), the tripletail Lobotes surinamensis (Bloch, 1790), and the shrimp Brachycarpus biunguiculatus (H. Lucas, 1846) were recorded from Lesvos and Nisyros islands, collected by fishermen.

Regarding the easternmost record, noteworthy is the collection of the small spotted dragonet *Callionymus maculatus* Rafinesque, 1810, recorded from the Israeli coasts about 60 years after its previous record, hence representing a very rare species in the area. Finally, the imperial blackfish *Schedophilus ovalis* (Cuvier, 1833) and the slender sunfish *Ranzania laevis* (Pennant, 1776), both rarely observed in the eastern Mediterranean Sea, were recorded off the coasts of Turkey, and close to Tabarja, in Lebanon, respectively. The first one was collected by fishermen, while the second one was found stranded, but still alive.

In conclusion, the above records represent an important contribution to our knowledge on the biodiversity of the Mediterranean basin, along both the geographical and bathymetrical gradients, and provide important information regarding the ecological habits and distribution ranges of several species.

### 1. WESTERN MEDITERRANEAN SEA

### 1.1 First record of *Acesta excavata* (Fabricius, 1779) in Blanes Canyon, Catalan margin

Pere PUIG and Meri BILAN

Acesta excavata (Fabricius, 1779) is a large-sized limid bivalve, often found associated with the reef-building cold-water corals (CWC) Madrepora oculata (Linnaeus, 1758) and Lophelia pertusa [now accepted as Desmophyllum pertusum (Linnaeus, 1758): see Addamo et al., 2016] (Rueda et al., 2019). Based on fossil records, this species was abundant during the Pleistocene, but today it is considered a rare species in the Mediterranean Sea (Taviani et al., 2019a).

Living specimens have been recorded only a few times in the Mediterranean basin, in the Ligurian and Tyrrhenian seas, mostly between 430 and 570 m, with the exception of a finding in the Var Canyon (France) at unknown depth, shallower than 1548 m (López Correa *et al.*, 2005 and references therein; Taviani *et al.*, 2019b).

Several living individuals of *A. excavata* were pictured during the ABRIC ROV survey in the Blanes Canyon (Catalan margin) (see locations in Figure 2). The majority of the specimens were found on the western walls of the canyon (41.528°N, 2.840°E and 41.524°N, 2.842°E) at depths 1051-1094 m. This is the deepest confirmed record of *A. excavata* in the Mediterranean Sea. The specimens were attached to the vertical rocky substrate, in close vicinity of cold-water corals (CWCs) such as *M. oculata*, *D. pertusum*, *Desmophyllum dianthus* (Esper, 1794) and gorgonian *Muriceides lepida* (Carpine & Grasshoff, 1975) (Fig. 3A-B). The bivalves were gap-

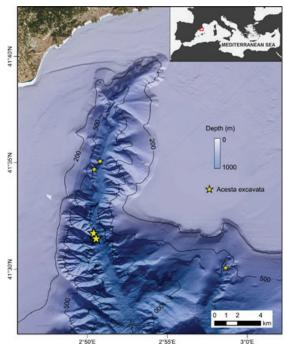


Fig. 2: Bathymetric map of the Blanes Canyon showing the locations where Acesta excavata was found during the ABRIC ROV survey. The larger stars denote the two deep sites where the specimens were more abundant.

ing and the orange mantle visible, although no tentacles were observed.

Acesta excavata is a rare and localized species in the western and central Mediterranean Sea. During the Pleistocene, it was widespread, but due to temperature rise in the Holocene, the suitable habitat for these species was reduced (Taviani et al., 2019a). Like D. pertusum, A. excavata is living at the edge of its ecological limits in the Mediterranean Sea and probably in the future these populations may reduce even more due to climate change (López Correa et al., 2005). The only known site in the Mediterranean basin that supports a similar community, is the Dohrn Canyon in the Gulf of Naples (Italy) where A. excavata was found on canyon walls at 350-470 m depth (Taviani et al., 2019b). Therefore, at present, submarine canyons prove to be the most suitable habitats for this species in the Mediterranean Sea.

## 1.2 New record of the gorgonian *Placogorgia coronata* Carpine & Grasshoff, 1975 in the Blanes Canyon (Catalan margin)

Jordi GRINYÓ and Meri BILAN

Placogorgia coronata Carpine & Grasshoff, 1975 is a gorgonian species of the family Plexauridae with an Atlanto-Mediterranean distribution. In Mediterranean waters this species is considered very rare, it has only been found in the Cassidaigne Canyon (Gulf of Lion) and in





Fig. 3: Acesta excavata (pointed by white arrows) on vertical canyon walls surrounded by Desmophyllum dianthus, Muriceides lepida (A), and by Desmophyllum pertusum and Madrepora oculata (B). Scales are 10 cm apart in both images.

the Terra le Rame Canyon (Ligurian Sea), where it occurs on bathyal environments between 470 and 1000 m depth (Carpine & Grasshoff, 1975; Enrichetti *et al.*, 2018).

During the ABRIC ROV cruise (February 2020), several colonies of *P. coronata* were observed on a vertical wall in the Blanes Canyon at 695 m depth (Fig. 4A), being the first time that this species has been found on the Catalan margin. Colonies were associated with both scleractinians and thanatocoenoses of the bivalve *Neopycnodonte zibrowii* Gofas, Salas & Taviani, 2009 (Fig. 4A-B) agreeing with previous observations in other Mediterranean bathyal environments (Enrichetti *et al.*, 2018; Sartoretto & Zibrowius, 2018). The observed colonies were dark yellow, presented a slender fan-shaped morphology, sparsely distributed branches (Fig. 4A-C) and measured between 13 to 24 cm height.

One colony was sampled (41.583°N, 2.844°E) with the ROV Liropus 2000 and kept alive at the experimental aquarium facilities of the Institut de Ciències del Mar (ICM-CSIC) (Fig. 4C). A small fragment of an apical branch was dissected to examine its sclerites morphology and verify the taxonomic identification. At the base of the anthocodium, large and robust thornscales with a wide base and few projections (2-4) were observed (Fig. 4D), being consistent with previous records of this species (Enrichetti *et al.*, 2018). Moreover, this thornscale robustness has been suggested to be a differential feature between *P. coronata* and *Placogorgia massiliensis* 




Fig. 4: Placogorgia coronata (Pc) colonies on A-B) Neopycnodonte zibrowii and scleractinian thanatocoenoses with other CWCs (Mo = Madrepora oculata, Ml: Muriceides lepida) (lasers = 10 cm). C) P. coronata colony in an experimental aquarium (scale = 10 cm). D) P. coronata thornscales (scale = 0.5 mm).

Carpine & Grasshoff, 1975, the other Mediterranean congeneric species. Thornscales in *P. massiliensis* are long and thin with a wide short base that generally ends up in two narrow transverse projections (Carpine & Grasshoff, 1975). This thornscale morphology was never observed while examining our sample.

### 1.3 First record of *Gaidropsarus granti* (Regan, 1903) in the Blanes Canyon, Catalan margin

### Meri BILAN and Jordi GRINYÓ

The Azorean rockling, *Gaidropsarus granti* (Regan, 1903) (Osteichthyes: Lotidae), is considered a rare species, originally described as from the Atlantic Ocean. The first record for the Mediterranean Sea occurred in 1989 in the Ligurian Sea; afterwards this species was observed in several sub-basins, namely in the Adriatic Sea, Tyrrhenian Sea, Ionian Sea and the Sardinia Channel (Bello, 2018 and references therein). This species was mostly observed as part of bycatch of trawling, longlining and traps, with few *in vivo* ROV sightings (Angeletti *et al.*, 2014; Bello, 2018 and references therein; Spinelli & Castriota, 2019). This species seems to be associated to rocky substrates and Vulnerable Marine Ecosystems (VMEs) (FAO, 2009) such as sponge grounds and/or coral forests, as highlighted in previous records.

The present study is the first record of *G. granti* for the Catalan margin and one of the few sightings of this species in its natural habitat (Fig. 5). It was sighted during the ABRIC cruise on 19 February 2020 in the Blanes Canyon (41.626°N, 2.855°E) at 470 m depth at the can-



Fig. 5: Gaidropsarus granti on rocky substrate in Blanes Canyon. Scale is 10 cm (distance between green lasers).

yon head (Fig. 5). The species was identified using Fish-Base (Froese & Pauly, 2019) based on the specific colour and shape patterns on its lateral side (Bello, 2018).

The individual was approximately 25 cm long. It was found on a vertical wall in close vicinity to cold-water corals (CWCs), such as *Madrepora oculata* and *Desmophyllum dianthus* (Esper, 1794). When spotted by the ROV, the individual tried to find refuge in the rocky substrate instead of fleeing to the water column. This corroborates the demersal nature of this species. Besides, reported stomach content (Bello, 2018) includes small benthic decapod crustaceans, such as *Munida* spp., which are associated with CWCs and sponge habitats.

There is an ongoing debate whether this species is native to the Mediterranean Sea or a colonizer from the Atlantic Ocean (Bello, 2018). Low number of records in the Mediterranean basin may be due to species habitat preferences, which include topographically complex deep-sea features with potential presence of VMEs. These areas are not suitable for bottom trawling and have been poorly explored with image-based technologies. This study shows the advantages of ROV exploration as it enables observations in the natural remote habitat, ultimately filling knowledge gaps on species ecology.

## 1.4 First record of the mesopsammic nudibranch *Embletonia pulchra* from the Ligurian Sea

### Federico BETTI and Riccardo CATTANEO-VIETTI

Embletonia pulchra (Alder & Hancock, 1844) (Gastropoda: Heterobranchia) is an enigmatic mesopsammic nudibranch, whose phylogenetic position within the Cladobranchia is still debated today (Edmunds, 2015). Despite the fact that this species is easily recognizable thanks to its peculiar shape, and it is known from northern Europe to the Mediterranean Sea, it suffers from a general paucity of published records, presumably due to small sizes (up to 7 mm) and burrowing habits (Schmekel



Fig. 6: Embletonia pulchra from the Ligurian Sea. a) a specimen close to one of its probable egg masses; b) close-up of the same specimen; c) a second specimen crawling on the eggs probably laid by the nearby polyclad Eurylepta cornuta.

& Portmann, 1982; Edmunds, 2015). In fact, with regards to the Mediterranean Sea, sightings are so far limited mainly to the Spanish coastline (Cervera *et al.*, 2004) and to Italy, where it is only known from the Gulf of Naples (Schmekel & Portmann, 1982) and Ustica Island (Castriota *et al.*, 2005).

During a biological survey conducted by SCU-BA diving on June 1st 2020 along the Noli Cape coast (44.19918°N, 008.41996°E) (Savona, Liguria), two E. pulchra were observed (Fig. 6a-c). The specimens were crawling under small pebbles on a coarse-sandy bottom, at approximately 6 m depth. The first specimen was ca. 6 mm in total length and was surrounded by four egg masses, glued to the lower surface of the pebble (Fig. 6a, b). Egg masses consisted of thin ribbons containing two rows of pearly white eggs, coiled in anticlockwise spirals (see for comparison Schmekel & Portmann, 1982; Edmunds, 2015) constituted by more than three turns (Fig. 6a). The second specimen was found ca. 40 m away from the first one, was approximately 4 mm in total length and was crawling on unidentified eggs [presumably belonging to the close-by polyclad Eurylepta cornuta (Müller, 1776)] (Fig. 6c). As very similar eggs were also found few centimetres away from the first specimen, on the lower side of the same pebble, these observations could suggest a feeding activity on the above-mentioned eggs.

The Noli Cape is regularly monitored by SCUBA diving and is already known to host a rich heterobranch fauna (Betti *et al.*, 2017); despite that, the presence of *E. pulchra* in the area has passed unnoticed until now. The present record extends the distribution of this species to the Ligurian Sea and suggests that this mesopsammic species crawls underneath large pebbles to lay its egg masses.

## 1.5 Occurrence of the carnivorous sponge *Lycopodina* hypogea in the north-central Tyrrhenian Sea

Marzia BO, Simonepietro CANESE and Federico BETTI

The carnivorous sponge *Lycopodina hypogea* (Vacelet & Boury-Esnault, 1996) (Demospongiae; Cladorhizidae) was originally described from a shallow-water marine cave found along the Provençal coast (Gulf of Lion) with stable low-temperature conditions closely resembling those of the deep-sea (Vacelet & Boury-Esnault, 1996). Successively, the increasing number of ROV surveys corresponded to a growing amount of records in the Atlantic-Mediterranean region, up to bathyal depths (Chevaldonné *et al.*, 2015). Despite this, many ecological and biological traits of *L. hypogea* remain unknown, probably due to the patchy distribution of the populations and the difficulties in spotting and sampling specimens at great depths.

During an extensive ROV survey conducted in 2014 in the Pontine Archipelago (Italy), two dense clusters of *L. hypogea* were observed at 188 m depth on skeletons of the black coral *Antipathella subpinnata* (Ellis & Solander, 1786) (Anthozoa; Antipatharia) (Fig. 7A-B), representing the first record of *L. hypogea* (Fig. 7C) for the north-central Tyrrhenian Sea (40.83392°N, 13.12963°E). Clusters account each for hundreds of specimens, forming one of the densest populations of this species known

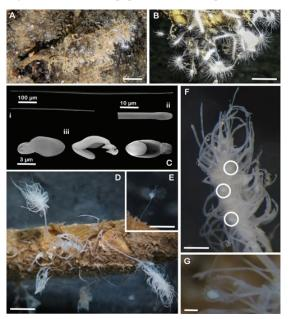


Fig. 7: A) Dead basal stem of Antipathella subpinnata covered by hydroids, sea anemones, serpulids, and a cluster of Lycopodina hypogea; B) close-up view of the carnivorous sponges; C) SEM images of spicules including i-ii) mycalostyles and subtylostyles, and iii) anisochelae; D) monopodial and branched peduncles; E) juvenile; F) incubating embryos (white circles); G) larva-like structure. Scale bars: A: 5 cm; B, D: 2 cm; E, F: 0.5 cm; G: 0.1 cm.

so far (up to one individual cm<sup>2</sup>) (Fig. 7B), comparable only to the one originally described in cave conditions (Vacelet & Boury-Esnault, 1996). The elevated position, here offered by the black corals, gives a better access to currents and favours high densities of *L. hypogea* as previously suggested for this species in other conditions (Bakran-Petricioli *et al.*, 2007). Coral skeletons are here indicated for the first time as a possible secondary substrate for this species so far reported only on rocks and wrecks (Chevaldonné *et al.*, 2015). The genus *Lycopodina* is no stranger to secondary substrates, with *Lycopodina occidentalis* (Lambe, 1893) known to live also on

dead glass sponges (Riesgo et al., 2007).

Individuals (up to 4 cm high) are monopodial or may show branched peduncles, often displaying a stolonal habitus (Fig. 7D). Solitary, newly settled individuals less than 1 cm high (Fig. 7E) provide evidence of sexual reproduction. Oval structures, about 1 mm long, are found within the pinacoderm and inside senescent filaments and may be related to spawning larvae (Fig. 7F-G). This mechanism for larval dispersal, in fact, is known in other carnivorous sponges (Riesgo *et al.*, 2007; Chu & Reiswig, 2014) and, combined to frequent asexual reproductive events, would support the reported densities.

#### 2. CENTRAL MEDITERRANEAN SEA

# 2.1 Spreading further east: documenting the further penetration of the Portuguese man o' war *Physalia physalis* (Linnaeus, 1758) within the central Mediterranean

Alan DEIDUN, Paolo BALISTRERI and Bruno ZAVA

Physalia physalis (Linnaeus, 1758), a pleustonic colony of polypoid and medusoid organisms known as the Portuguese man o' war, is equipped with a particularly potent toxin that is potentially deadly to humans, and is not native to the Mediterranean Sea, being known from tropical and sub-tropical latitudes of the Indian, Pacific and Atlantic oceans (Prieto et al., 2015). The most recent records of this species from Maltese waters dates back to June 2010 (Deidun, 2010), with Castriota et al. (2017) reporting two colony strandings from the Strait of Messina (south Tyrrhenian Sea) in March 2009 and in March 2014 as well as one colony stranding from the island of Lampedusa (Pelagian Islands, western Strait of Sicily) in April 2009. This note documents a total of seven, two and one unpublished records of P. physalis respectively from the coastal areas of the Maltese and Aegadian archipelagoes and the island of Sardinia. The reported sightings were made over the 2011-2020 period (Table 2) through citizen science campaigns (Spot the Jellyfish, Aliens in the Sea) conducted by the authors within the area of interest. Figure 8 illustrates some of the P. physalis colonies listed in Table 2.

It is interesting to note that all the Aegadian and the majority of the Maltese P. physalis records were made along coastal areas having a western or northwestern aspect, in support of the Atlantic origin of the species. This hypothesis is further supported by two observations inherent to the P. physalis records documented in this study. Firstly, with the exception of one record, all records were made during the late winter and early spring (March-May) period, which is consistent with the timing (January-February) of the first seasonal sighting of the colonies along the Atlantic and Alboran Sea coastline of Spain. It is feasible to consider the two-month interval between the first seasonal appearance of the colonies along the Spanish coasts and the timing of their appearance in the central Mediterranean to suffice for the approximately 2000 km-long voyage between the two locations. Secondly, whilst the majority of P. physalis colonies recorded within the Prieto et al. (2015) study belonged to the <15 cm-pneumatophore categories, nine out of the colonies recorded in the current study had pneumatophores which exceeded 15 cm, suggesting a temporal permanence and corresponding increase in size of the colonies within the Mediterranean Basin following their entry from the Atlantic Ocean.

This hypothesis is further supported by the fact that the only recorded colony in the current study displaying a pneumatophore length inferior to 15 cm was the one beached in Sardinia, which corresponds to our western-

**Table 2.** List of unpublished *Physalia physalis* records from the Maltese and Aegadian islands for the 2011-2019 period. All records were single, isolated colonies.

Archipelago	Date	Locality	Coordinates	Collected
Maltese	08.03.11	Sa Maison	35.8948°N - 14.4995°E	Specimen
Maltese	05.03.12	Ghajn Tuffieha	35.9280°N - 14.3434°E	Photography
Maltese	07.04.14	Xlendi	36.0294°N - 14.2154°E	Photography
Maltese	19.05.18	Ghasri valley (Gozo)	36.0788°N - 14.2285°E	Photography
Maltese	23.05.18	Valletta Grand Harbour	35.9013°N - 14.5200°E	Specimen
Maltese	12.01.19	Ghajn Tuffieha	35.9280°N - 14.3434°E	Photography
Maltese	17.04.19	North Comino Channel	36.0252°N - 14.3255°E	Specimen
Aegadian	11.04.14	West coast of Levanzo	38.0154°N - 12.3312°E	Photography
Aegadian	25.05.18	West coast of Favignana	37.9372°N - 12.2709°E	Photography
Sardinia	18.05.20	West coast of Sardinia	39.6992°N –8.45404°E	Photography



Fig. 8: A) Physalia physalis colony collected at Sa Maison (Malta) in March 2011; B) P. physalis colony beached at Ghajn Tuffieha (Malta) in March 2012; C) P. physalis colony beached at Ghajn Tuffieha (Malta) in January 2019; D) P. physalis colony beached along the west coast of the island of Levanzo (Aegadian islands) in April 2014.

most record of the species. Where possible (i.e. when colonies were collected and not just photographed), a broad-brush morphological examination was made. All the examined colonies (three out of the 10 colonies) displayed more than one long tentacle, leading us to ascribe the same colonies to *P. physalis*.

Whilst the majority of the species' records within Prieto *et al.* (2015) for the Spanish Alboran coastline consisted of swarms of colonies, all the records within the current study, as well as those reported in Castriota *et al.* (2017), consisted of single, isolated colonies, suggesting that the colonies observed within the central Mediterranean represented outlying, vagrant ones which emancipated from the main population.

Within the Ionian, there are no published records for *P. physalis* east of the Maltese Islands, suggesting that the colonies do not make landfall once they reach this part of the basin. There are also no records of the species from southern regions of the Tyrrhenian Sea, with the exception of the single record from the Strait of Messina (Castriota *et al.*, 2017), with the Aegadian Island records from the current study suggesting that Strait of Sicily is occasionally a gateway for colonies of the species to venture further west within the basin.

## 2.2 First records of the sand crab *Albunea carabus* (Linnaeus, 1758) in Libyan waters (Decapoda, Anomura, Hippoidea)

Sara A.A. AL MABRUK, Bruno ZAVA and Maria CORSINI-FOKA

The first study on the marine decapod crustacean fauna of Libya was conducted in Cirenaica by Colosi (1923), who found 15 species. Later, Maccagno (1939) described 25 decapods species, on the base of material collected by Enrico Tortonese from the littoral zone of Tripoli. Infor-

mation on the decapod fauna diversity of Libya is prevalently related to commercial species (see for example Holthuis, 1987) and alien species too (Shakman *et al.*, 2019), but various studies performed in the last decade allowed to accumulate knowledge on decapod variety and abundance in different coastal areas of the country (for example Abushaala *et al.*, 2014). Taking into account related literature, at least 80 marine decapods are known from the coastal waters of Libya, including four alien crabs.

The sand crab *Albunea carabus* (Linnaeus, 1758) is the single species of the family Albuneidae living in the Mediterranean Sea. It is known from the eastern Atlantic and appears widely distributed in the Mediterranean basin, but up to date, its occurrence has not been reported from several regions, such as the Libyan coasts, the Adriatic and the Ionian seas (Zava *et al.*, 2019). It lives on sandy environments where the water is prevalently turbid, often with high hydrodynamism.

From 2014, the creation of an online citizen science web site called "Marine Biology in Libya" (http://marinebiology.ly) gave us the opportunity to collect useful citizen-generated data on the distribution of indigenous and non-indigenous marine species in the Libyan region.

On August 6<sup>th</sup> 2018, a specimen of *Albunea carabus* was caught using a trammel net for cuttlefish, called locally "Badi" net, in the waters off the city of Zuwarah, west Libya (approximate coordinates 32.924°N, 12.123°E), at about 5 m of depth, on a rocky bottom with seagrass meadows and scattered sandy areas. In the same net, the fishes *Umbrina cirrosa* (Linnaeus, 1758) and *Sphyraena flavicauda* Rüppell, 1838 and the cephalopod *Sepia officinalis* Linnaeus, 1758 were collected. A second specimen (Fig. 9A-B) was fished on November 7<sup>th</sup> 2019 off the city of Ra's Al Hilal, East Libya (approximate coordinates 32.911°N, 22.177°E), with a trammel net, at 20 m





Fig. 9: Dorsal (A) and ventral (B) view of Albunea carabus observed at Ra's Al Hilal, Libya (photo by Khalifa M. Abdulghader).

of depth. The specimens were identified from photos uploaded in the above-mentioned site, following literature cited in Zava *et al.* (2019). The crabs were released by the fishing operators, consequently no information on their size and sex is available.

This note documents the first two records of *A. carabus* for the Libyan waters and fills a significant knowledge gap regarding the distribution of the species along the Mediterranean coasts. Its occurrence in the Libyan waters was expected since the species occurs in Tunisia and Sicily at west and in Egypt at east.

### 2.3 Record of the rare sea star *Coronaster briareus* in the Taranto Gulf (Ionian Sea)

Margherita TOMA and Simonepietro CANESE

The genus *Coronaster* (Echinodermata, Forcipulatida, Asteriidae) comprehends eight species, six of them occurring only in the Pacific Ocean and two, namely *Coronaster volsellatus* (Sladen, 1889) and *Coronaster briareus* (Verrill, 1882), known also from the Atlantic Ocean (Clark & Downey, 1992; Mah, 2020).

Coronaster briareus is mainly present in the western Atlantic Ocean, from New Jersey to Venezuela, but it has also been recorded from the Cape Verde Islands and the Great Meteor and Irving seamounts (Clark & Downey, 1992). In the Mediterranean Sea, this species has been recently reported from Maltese waters (Sicily Channel) (Evans et al., 2016), where 26 individuals were sighted during an ROV survey at 240-562 m depth. One specimen was collected for morphological examination, which confirmed the identification. Other specimens of Coronaster, some of which with a different coloration (light brown to creamy), were reported also from the Alboran Sea (Hebbeln et al., 2009), as well as from areas nearby the Gibraltar Strait (Evans et al., 2016).

During an ROV survey made in 2009 along the Ioni-




Fig. 10: ROV image of Coronaster briareus in the study site. The specimen is hidden in a crevice nearby a large scorpionfish Scorpaena elongata Cadenat, 1943. On the top of the boulder, a colony of the cold-water coral Dendrophyllia cornigera (Lamarck, 1816) is visible. Inset: close-up view of the sea star, with the five rows of white spines being clearly visible. Scale bar: 10 cm.

an coasts of Calabria (Italy), an individual of *C. briareus* was reported on the Amendolara Bank at 185 m depth (39.83°N, 16.82°E). It represents the first record of this species along the Italian coasts, increasing to 28 the number of asteroids of the Italian fauna (Matarrese, 2010).

The specimen was found in a crevice of a small rocky boulder surrounded by muddy bottom, in agreement with the known habitat preferences and depth range distribution of this species (Fig. 10) (Evans *et al.*, 2016). The number of arms (10), the size (30 cm diameter), the colour of the body (bright red) and the characteristics of the spines (white, slender, encircled by a dense wreath of pedicellariae, well organized in five radial rows) were used as main visual taxonomic characters for the identification.

The presence of numerous individuals of *C. briareus* in several localities close to the Strait of Gibraltar, in Maltese waters and in the Ionian Sea possibly indicates a widespread southern distribution of this species in the Mediterranean basin.

## 2.4 Confirmed occurrence of the agujon needlefish *Tylosurus imperialis* (Rafinesque, 1810) in the Hellenic Ionian Sea

Vlasis KETSILIS-RINIS and Martha KOUTSIDI

According to the World Register for Marine Species, the genus *Tylosurus* (family Belonidae) comprises eight species among which *Tylosurus imperialis* (Rafinesque, 1810) and *Tylosurus choram* (Rüppell, 1837) inhabit the Mediterranean Sea. The subtropical *T. imperialis* [previously reported as *Tylosurus acus imperialis*] has been recorded from the Tyrrhenian and Ligurian seas, the Tunisian waters, the east and west Ionian and Adriatic seas, the Aegean Sea and the Levantine Sea (Bauchot, 1987; Chaari *et al.*, 2014; Imsiridou *et al.*, 2016 and references therein; Zorica *et al.*, 2016). The species is epipelagic, inhabits offshore and coastal waters and can reach 140 cm of standard length (Chaari *et al.*, 2014).

Although the east Ionian waters are included in the range of the species (cf Bauchot, 1987), precise locations, depths of occurrences, morphometrics and/or other biological features of this uncommon fish are not found in the literature. In this work, the presence of *T. imperialis* is ascertained for the first time in the central Ionian Sea, Greece, and biological data are reported.

Four individuals were collected during onboard sampling trips from the application of the European Union Data Collection Framework (EC 199/2018) in the eastern Ionian Sea (GFCM area: GSA20). One of the individuals (Fig. 11a), was captured by gillnet along the north coast of Patraikos Gulf (38.303344°N, 21.451815°E) on 18 July 2018, at a depth of 15 m, while the remaining three individuals were captured at 0.5-2 m of depth along the north coast of Patraikos Gulf (38.342796°N, 21.589079°E) on 10 June 2019, using spear.

Morphometric measurements, taken as in Imsiridou et al. (2016), and meristics, total weight (TW), gonad

weight, sex and gonadal maturity stage according to Nikolsky (1976), were recorded (Table 3). Otoliths were collected, stored dry, burned and then read under stereoscope in water, using reflecting light against a black background at a magnification of 10×. Specimens were identified following Bauchot (1987).

The total length-upper caudal fin lobe, total length-lower caudal fin lobe and TW, were respective-

ly 929.5±91.8 mm, 952±93.3 mm and 1166.82±472.67 g (Table 3). All individuals were females and sexually mature, at stage 4 and 5 (Table 3, Fig. 11b). Fin rays counts and main proportions (Table 3) agreed with Imsiridou *et al.* (2016). The age of the four females, read from eight otoliths, ranged from three to four years (Fig. 11c), in agreement with Chaari *et al.* (2014), where the age of females spanned up to six years.




Fig. 11: (a) Specimen of *Tylosurus imperialis* from Patraikos Gulf, Ionian Sea, Greece, July 2018 (Individual 1, Table 3), (b): Female gonads at maturity stage 5 according to the macroscopic maturity scale of teleost fish (Nikolsky, 1976), (c): Individual's otolith in which the annual rings, indicating the age of three years old, are highlighted.

**Table 3.** Morphometric measurements (mm), meristic counts and weights (g) of four *Tylosurus imperialis* individuals from Patraikos Gulf, Greece. (BL: distance from the posterior margin of the opercula to the base of the caudal fin)

Parameters	1 2		3	4	
	9	9	2	9	
Total length (lower lobe)	873	1087	917	931	
Total length (upper lobe)	857	1064	893	904	
Standard length	805	993	835	844	
Fork length	833	1028	866	876	
Body length (BL)	569	712	591	612	
Head length (HL)	236	281	244	232	
Preanal length	601	737	848	631	
Preanal fin length	624	770	861	654	
Predorsal length	631	789	865	662	
Prepectoral length	242	293	246	236	
Preventral length	493	592	514	511	
Pectoral fin length (left-right) (P)	63.2-62.2	78.69-78.78	62.05-67.22	64.69-62.36	
Ventral fin length (left-right) (V)	44.8-37.9	55.75-52.56	51.21-54.52	48.74-43.98	
Dorsal fin length (height) (D)	49.2	53.19	44.09	44.04	
Anal fin length (height) (A)	52.3	60.42	55.55	53.01	
Dorsal fin base length	145.9	171.24	148.18	157.17	
Anal fin base length	123.8	155.27	131	141.32	
Pectoral fin base length (left-right)	16.9-16.8	24.65-23.27	18.5-18.19	18-17.59	
Ventral fin base length (left-right)	9.2-9	12.69-12.57	10.77-11.55	9.9-11.41	
Upper jaw length	149	175.53	152.44	141.43	
Lower jaw length	151.9	178.23	155.74	144.5	
Maximum body depth	56.8	80.23	55.22	58.74	
Minimum body depth	10.8	17.05	12.55	13.9	
Eye diameter (left-right)	21.6-17.4	23.85-24.77	20.95-20.11	20.775-19.83	

continued

Table 3 continued

Parameters	1	2	3	4
	9	2	2	2
Interorbital width	28.8	36.86	31.2	29.39
Dorsal fin rays	24	24	25	25
Anal fin rays	23	22	23	24
Pectoral fin rays (left-right)	13-14	13-13	14-14	13-13
Ventral fin rays (left-right)	6-6	6-6	6-6	6-6
BL/HL	2.4	2.5	2.4	2.6
BL/P	9.0-9.1	9.0-9.0	9.5-8.8	9.5-9.8
BL/V	12.7-15	12.8-13.5	11.5-10.8	12.6-13.9
BL/D	11.6	13.4	13.2	13.9
BL/A	10.9	11.8	10.6	11.5
Maturity stage of gonads	5	5	4	4
Gonad length	336	397	262	298
Gonad weight	157.1	283.5	65.9	85.18
Total weight	842.3	1865	918	1042
Net weight	615	1413	757	832

### 3. ADRIATIC SEA

## 3.1 The white grouper, *Epinephelus aeneus* (Geoffroy Saint-Hilaire, 1817), reached the northernmost point in the colonization of the Adriatic Sea

### Jakov DULČIĆ and Valerio SBRAGAGLIA

Climate change is rapidly affecting marine biodiversity redistribution of the Mediterranean Sea, which is warming faster than any other region in the world (Lejeusne *et al.*, 2010). In particular, the warming of the Mediterranean Sea in response to climate change is triggering a northward expansion of species, which has been especially documented in teleost fish due to their high dispersal potential. Such changes were also recorded in the northernmost part of the Adriatic Sea (Lipej *et al.*, 2009), which represents one of the coldest sectors of the Mediterranean Sea.



Fig. 12: Photo of the white grouper, Epinephelus aeneus, caught by a spearfisher on 13th May 2020 near Trieste.

The white grouper, Epinephelus aeneus (Geoffroy Saint-Hilaire, 1817), is considered very rare in the Adriatic Sea and biological information on this species are very scarce. On 13th May 2020, an adult specimen of the white grouper (Fig. 12) was caught by a spearfisher at a depth of 24 m off Trieste (45.6093°N, 13.4939°E; Fig. 13). The identification was based on the main characteristics for distinguishing E. aeneus from other species of the genus Epinephelus, which is the presence of 3 or 4 pale blue (or white) lines across the operculum. The total length of specimen was approximately 70 cm and its weight was 4.8 kg. The first records of this species in the Adriatic Sea dates to 22<sup>nd</sup> February and September 1999, when two specimens were caught off Dubrovnik (southern Adriatic; Glamuzina et al., 2000; Fig. 13). The second report was on the record from 5th March 2006 of the island of Dugi Otok (middle Adriatic: (Dulčić et al., 2006; Fig. 13)

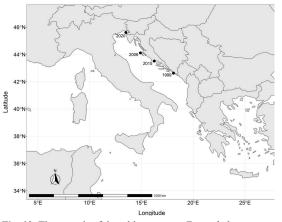


Fig. 13: The records of the white grouper, Epinephelus aeneus, in the Adriatic Sea according to their year of occurrence.

and the last (third) was on 2015 near the Island of Čiovo (middle Adriatic: Đođo *et al.*, 2016; Fig. 13). Therefore, the capture reported here represents the northernmost-evidenced record of the species in the Adriatic Sea.

The colonization of new areas by different grouper species could lead to significant changes in their ichthyofauna composition. As top carnivorous species and since they are among the largest coastal fish species, groupers could influence marine ecosystems and affect fishery dynamics (Đođo *et al.*, 2016). The record reported here also highlights the importance of recreational fishers in detecting changes in the marine ecosystem such as the northward expansion of species (Sbragaglia *et al.*, 2020). Indeed, recreational fishers represent a widespread network of observers that – if properly integrated in research monitoring programs – can provide an unprecedented contribution to scientific knowledge.

## 3.2 Haliotis mykonosensis Owen, Hanavan & Hall, 2001 (Mollusca: Gastropoda) in the Adriatic Sea

#### Alan PETANI and Fabio CROCETTA

The family Haliotidae Rafinesque, 1815 is monogeneric and includes herbivorous sea snails widely distributed worldwide and commonly known as abalones (Geiger & Owen, 2012). Three native species live in the Mediterranean Sea, namely *Haliotis tuberculata* Linnaeus, 1758, *Haliotis stomatiaeformis* Reeve, 1846, and *Haliotis mykonosensis* Owen, Hanavan & Hall, 2001, whereas few occurrences of a fourth species, namely *Haliotis rugosa pustulata* Reeve, 1846, have been reported from the Mediterranean Sea (see Crocetta & Rismondo, 2009; Owen, 2013). This latter species is native from the western Indian Ocean, and thus may have arrived in the Medi-

terranean via shipping or Lessepsian migration, although additional confirmed records are necessary before considering this species as a permanent Mediterranean inhabitant. Among native species, H. mykonosensis has recently raised the attention of the scientific community, with Appolloni et al. (2018) suggesting it to be a junior synonym of Haliotis secernenda Monterosato, 1877, a change that was not implemented in MolluscaBase (2020). Although the lack of implementation was done with no explanation, we agree with it as H. secernenda better fits the status of nomen dubium (ICZN glossary: a name of unknown or doubtful application) rather than of a senior synonym of H. mykonosensis. Notwithstanding such a nomenclatural issue, differences between the three native species, and mostly between H. tuberculata and H. mykonosensis, were recently summarized by Crocetta & Rismondo (2009), who stressed the necessity to couple shell morphology with the analysis of soft parts (epipodia) as to obtain certain identifications. In addition, the three native species also possess different distributions, only partially overlapping. In fact, H. tuberculata possesses the widest one among them, living in the entire Mediterranean Sea, H. stomatiaeformis only lives in Malta and Italy (Lampedusa and Catania area, Sicily) and H. mykonosensis was originally described from Greece and subsequently recorded from Italy (mostly Tyrrhenian Sea) and France (Corse) (Crocetta & Rismondo, 2009; Geiger & Owen, 2012; Appolloni et al., 2018).

During periodic research conducted by one of us (AP) on the eastern Adriatic malacofauna, the presence of *H. mykonosensis* was noticed in Croatia since 2008, and in particular 153 living specimens were found in 11 different localities, namely Luka Krijal (44.3347°N, 14.5944°E) and Uvala Premuda (44.3261°N, 14.6172°E) at Premuda Island, Punta Lopata (44.1244°N, 14.8769°E), Uvala Telašćica (43.8647°N, 15.2008°E), and Punta Pan-

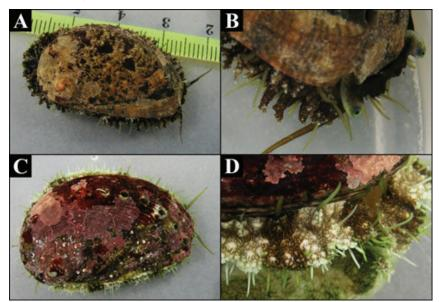


Fig. 14: Haliotis species found in sympatry at Telašćica (Croatia). A-B. Haliotis mykonosensis: entire specimen and its epipodia. C-D. Haliotis tuberculata: entire specimen and its epipodia.

tera (44.1627°N, 14.8233°E) at Dugi Otok Island, Uvala Tužbine (43.7955°N, 15.6013°E) at Murter Island, two different localities (44.3258°N, 15.0172°E; 44.2919°N, 15.0383°E) at Vir Island, Uvala Lojena (43.8202°N, 15.2494°E) and Mana Island-Balun Island (43.8030°N, 15.2569°E) at Kornati Island, and Punta Bonastar (44.1986°N, 14.8394°E) at Molat Island. In agreement with published literature, all the specimens were found

between 2 and 5 meters depth nearby *Posidonia oceanica* (Linnaeus) Delile meadows, often in sympatry with *H. tuberculata*, although the latter species was always found more commonly in shallower waters (Fig. 14). The present paper contributes to the knowledge of the distribution of *H. mykonosensis* in the Mediterranean Sea and first extends it to the Adriatic Sea.

#### 4. EASTERN MEDITERRANEAN

## 4.1 First records of the black coral *Parantipathes larix* (Esper, 1788) from the deep eastern Mediterranean Sea

Vasilis GEROVASILEIOU, Christopher J. SMITH and Chryssi MYTILINEOU

The black coral *Parantipathes larix* (Esper, 1788) (Anthozoa: Antipatharia) is among the cold-water corals which can form "animal forests", either mono-specific or mixed with other species, from the shelf edge to the bathyal depths of the Mediterranean Sea (Bo *et al.*, 2014; Chimienti *et al.*, 2019b). This antipatharian is characterized by single-stem or sparsely branched colonies, with a bottlebrush morphology, and can reach up to 2 m in height. It is known from several locations in the western Mediterranean Sea, occurring mostly at a depth range of 90 to 460 m, while it is occasionally found in deeper waters (Chimienti *et al.*, 2019b). *Parantipathes larix* has been included in Annex II (List of Endangered and Threatened Species)

of the Barcelona Convention and was recently assessed as "Near Threatened" in the IUCN Red List of Endangered Species due to an inferred population reduction of about 20%, being vulnerable to existing fishing pressure on deep hard grounds (Otero *et al.*, 2017; 2019).

This study presents the first observations of *P. larix* in Hellenic waters and the eastern Mediterranean Sea, recorded with the ROV "Max Rover" of the Hellenic Centre for Marine Research (HCMR), from four distinct locations in the Aegean, Libyan and eastern Ionian seas: (1) 12 colonies were observed in 2003 on low outcropping reefs with mixed assemblages of tetractinellid sponges and the anthozoan *Callogorgia verticillata* (Pallas, 1766) at 473 m depth (Fig. 15A), off southwestern Chios Island, Central Aegean Sea (approximate coordinates: 38.073°N, 25.437°E); (2) one colony was observed in 2008 on an amphora at 597 m depth (Fig. 15B) off Chryssi Island, off south Crete, Libyan Sea (approximate coordinates: 34.749°N, 25.709°E); (3) one colony was observed in 2009 on a stone on fine sedimentary seabed with scat-




Fig. 15: ROV video images of Parantipathes larix from the eastern Mediterranean Sea. A) Deep outcropping rocky reefs with mixed assemblages of the anthozoans P. larix (orange arrows) and Callogorgia verticillata (grey arrows) and tetractinellid sponges (white arrow); B) P. larix on an amphora and a piece of plastic litter; C) P. cf. larix on a stone and a white unidentified sponge; D) P. cf. larix colony on hard substrate, covered with a thin sediment layer, and the associated pandalid shrimp Plesionika gigliolii. Date (top right) and depth (down right) are noted in images B, C, and D. Images are unscalable due to zoom lens.

tered rocks and bedrock outcrops at 697 m (Fig. 15C), in Kasos Strait, south Aegean Sea (approximate coordinates: 35.542°N, 26.530°E); and (4) one colony was observed in 2009 on a boulder covered with a thin layer of sediment, at 487 m depth (Fig. 15D) off Kefalonia Island, eastern Ionian Sea (approximate coordinates: 38.065°N, 20.285°E). The pandalid shrimp *Plesionika gigliolii* (Senna, 1902) was found associated with the coral. The latter two records show a reddish phenotype with a more planar arrangement of the lateral pinnules, which are considered unusual features for *P. larix*.

The bathymetric range of *P. larix* in the study area (473-704 m) was deeper than in the western Mediterranean Sea (Chimienti *et al.*, 2019b). The closest record of *P. larix* is from the Sea of Marmara (Çinar *et al.*, 2014 and references therein) while all other published records are from the western Mediterranean Sea (Chimienti *et al.*, 2019b). However, given the limitations of taxonomic identification based only on photographic material, future examination of collected specimens is considered necessary. This will help also clarify the taxonomic position of the two observed phenotypes.

Further surveys are required in order to fill existing distribution gaps and develop conservation actions for protected taxa and vulnerable assemblages in the deep eastern Mediterranean Sea, in the light of current activities (deep-water fisheries) and future plans for offshore oil and gas exploration.

### 4.3 Confirmation of the rare brown alga *Treptacantha* squarrosa occurrence in the eastern Mediterranean Sea

### Konstantinos TSIAMIS and Maria SALOMIDI

Treptacantha squarrosa (De Notaris) Orellana & Sansón, previously known as Cystoseira squarrosa De Notaris, is a Mediterranean endemic and one of the rarest species of the Treptacantha/Cystoseira/Carpodesmia complex (Orellana et al., 2019). Based on Alongi et al. (2002), it has disappeared in the original type locality (Nice, France) and its presence has been confirmed only to few localities of the western Mediterranean Sea (e.g. Genova, Dalmatia, and Palermo), while other Mediterranean records were proved to be misidentifications. When it comes to the eastern basin, the species has been reported only from Turkey (Taskin et al., 2008) lacking description and confirmation, and from various locations in Greece (see Tsiamis et al., 2013 and references therein). However, the Hellenic records lack sufficient documentation as well, and they were treated as debatable by Tsiamis et al. (2013) and Alongi et al. (2002) pending new information. The latter authors also mentioned that the only herbarium specimens from Greece (Attica), located at the Riksherbarium in Stockholm and labelled as Cystoseira squarrosa, actually belonged to Cystoseira corniculata (Turner) Zanardini.

In the present study, the occurrence of *Treptacantha* squarrosa is confirmed for the first time in the eastern Mediterranean Sea. Several individuals were detected



Fig. 16: Treptacantha squarrosa in the field (photo by Yiannis Issaris/HCMR).



*Fig. 17:* Habit of *Treptacantha squarrosa*; scale bar = 1 cm.

at 0-20 cm depth on natural and semi-natural sheltered rocks in Milos Island, south Aegean Sea (Kanavas port; 36.709763°N, 24.466918°E) in 2009, and subsequently in 2019 and 2020 (Fig. 16). Associated flora included *Amphiroa rigida* Lamouroux and *Jania* spp. Herbarium voucher specimens are deposited in the ATHU Herbarium (University of Athens) as well as in the herbarium base of the Hellenic Centre for Marine Research.

Habit bush-like, non-caespitose, brown to yellow, rigid, up to 20 cm high (Fig. 17); one erect primary axis, short, up to 4 cm high, usually branched at right angles, attached to substratum by a robust discoid base of 1 cm in diameter; axis apex slightly prominent and smooth; tophules numerous, oblong and warty; primary branches terete, densely ramified to secondary terete branches; spinose appendages (leaves) present, robust, rigid, densely

located in the upper parts; leaves' apices bifid or trifid, occasionally multifid; aerocysts absent; conceptacles at swollen bases of the spinose appendages in the upper parts.

Treptacantha squarrosa is a canopy-forming and habitat-creating keystone species. As all Treptacantha/Cystoseira/Carpodesmia species, it is highly sensitive to natural and human disturbance. To be mentioned that the species is listed in the Annex II (List of Endangered and Threatened Species) of the Protocol of the Barcelona Convention concerning Specially Protected Areas and Biological Diversity in the Mediterranean (UNEP-PAM-RAC/SPA, 2012).

## 4.4 Historical occurrence of the endangered bluntnose sixgill shark *Hexanchus griseus* (Bonnaterre, 1788) in the northeastern Aegean Sea

### Vasiliki KOUSTENI

The bluntnose sixgill shark *Hexanchus griseus* (Bonnaterre, 1788) is a large shark, globally distributed in subarctic, tropical and temperate waters (Compagno, 1984). Although it is mostly considered as a deep-water shark, it exhibits diurnal vertical movements from the surface to 2490 m, corresponding to a versatile life mode useful to live in a variety of habitats, where it plays the important role of top predator (Ebert, 1986). *H. griseus* is a generalist predator feeding on a variety of marine organisms, including other chondrichthyans (Compagno, 1984; Ebert, 1986), and reproduces through viviparity with litter size reaching 74 cm in total length (Ebert, 1986). The species matures at a smaller size in the Mediterranean than other seas, while females mature at larger size than males in all

areas (Capapé et al., 2003 and references therein). H. griseus is widely distributed in the Mediterranean Sea; most of its records are sporadic and is usually neglected from data collection due its rareness and low economic value (Vella & Vella, 2017 and references therein). It is worth noting that a scientific survey of the historical records of H. griseus in the Mediterranean Sea since 1892 showed that the species has been captured in restricted areas, more commonly in the western than in the eastern basin (Capapé et al., 2003), which is also depicted in a recent study (Mancusi et al., 2020 and references therein). The biology of the species in the Mediterranean is also poorly known (Capapé et al., 2003). With special regard to the Hellenic waters, sporadic references of the species have been reported at irregular intervals in the Aegean and Ionian Seas (Papaconstantinou, 2014) and there is significant lack of knowledge regarding its biological features.

On 8th October of 2008, a mature male H. griseus individual was captured incidentally by a commercial bottom trawler in the northeastern Aegean Sea, near Psara Island, at depths between 330-476 m. The trawl route included the following geographical positions: 38.665°N, 25.483°E; 38.549°N, 25.425°E; 38.550°N, 25.390°E; and 38.663°N, 25.391°E. A photographic collection of some morphological and reproductive features of the specimen is presented in Figure 18. The specimen reached 290 cm in total length and weighed 100 kg. Its claspers were rigid and sperm flow was observed from the cloaca. The main diagnostic features of the species were recognized and included a stout body with long tail, head broad with six gills, mouth ventral, lower jaw with 6 rows of large comb-shaped teeth on each side, upper jaw with smaller teeth, one dorsal fin, and caudal peduncle short and stout (Compagno, 1984).

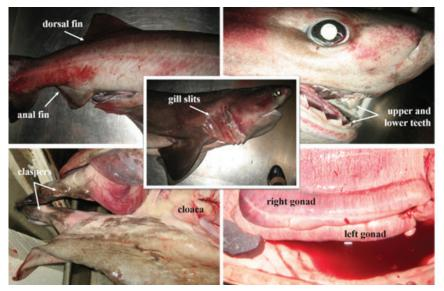


Fig. 18: Some morphological and reproductive features of a mature male Hexanchus griseus specimen caught incidentally in the northeastern Aegean Sea on 8th October of 2008 (photos by V. Kousteni).

## 4.5 New records of rare fish and decapod species from the Aegean Sea (Lesvos and Nisyros Islands)

Ioannis E. BATJAKAS and Thodoros E. KAMPOURIS

The present note reports on the finding of three rare fish species in the northeastern Aegean Sea (off Lesvos Island) and a cryptobiotic decapod from the southeastern Aegean Sea (Nisyros Island, Dodecanese area).

The tripletail, *Lobotes surinamensis* (Bloch, 1790), is a cosmopolitan, migratory, benthopelagic species inhabiting tropical and temperate marine waters. Despite various records in other areas (Ligurian Sea, southern Tyrrhenian Sea, and Central Mediterranean Sea) (Tiralongo *et al.*, 2018; Gerovasileiou *et al.*, 2020), in the eastern Mediterranean Sea there are only sporadic records and it is considered rare (Golani *et al.*, 2006; Minasidis *et al.*, 2020). Two specimens of *L. surinamensis* were caught by longline in 2015 off Plomari, Lesvos Island (approximate coordinates 38.9701°N, 26.3569°E) (Fig. 19A), representing the second record of the tripletail from Lesvos Island after 2009 (Minasidis *et al.*, 2020).

The Atlantic pomfret, *Brama brama* (Bonnaterre, 1788), is a cosmopolitan species that performs vertical and seasonal migrations in tropical and temperate waters of the world (Quinzán *et al.*, 2016). In Greece, it is only known by a few of records (Papaconstantinou, 2014), excluding Lesvos Island. A specimen (Fig. 19B) was caught off Plomari, Lesvos Island, by longline targeting swordfish in 2017 (approximate coordinates 38.9761°N, 26.3163°E).

The Rudderfish, *Centrolophus niger* (Gmelin, 1789), is a species rarely observed in the Mediterranean waters. It is a pelagic species dwelling over the continental shelf, commonly found at 200-400 m, forming small groups (Golani *et al.*, 2006). Though that is widely distributed in Aegean and Ionian seas, it is unreported from Lesvos Island (Papaconstantinou, 2014). A specimen of *C. niger* (Fig. 19C) was caught by longline, off Plomari (approximate coordinates 38.9573°N, 26.4175°E).

Brachycarpus biunguiculatus (Lucas, 1846) is a circumtropical species of the Palaemonidae family. It has a wide distribution in Mediterranean Sea, yet it is rarely recorded (Kampouris et al., 2018; Kondylatos et al., 2020). It is the only species of genus Brachycarpus occurring in Mediterranean waters and till very recently was unknown from the Aegean Sea. The only published records are from Santorini Island and Legrena, Saronikos Gulf (Kampouris et al., 2018). Very recently, the species was recorded from Rhodes Island (Kondylatos et al., 2020) Here we present further records of B. biunguiculatus from Nisyros Island (approximate coordinates 36.5570°N, 27.1916°E), Dodecanese (Fig. 19D). All specimens (four in total) were found in the stomach content of the non-indigenous lionfish Pterois miles (Bennett, 1828). The identification was based on the visible criteria according to Okuno & Osawa (1994).

### 4.6 Records of *Schedophilus ovalis* from Turkey and *Ranzania laevis* from Lebanon

Sinan MAVRUK and Michel BARICHE

Four species of medusafishes (Actinopterygii, Centrolophidae) inhabit the Mediterranean Sea: Centrolophus niger (Gmelin, 1789), Hyperoglyphe perciformis (Mitchill, 1818), Schedophilus medusophagus (Cocco, 1839) and Schedophilus ovalis (Cuvier, 1833). Of these, C. niger and S. ovalis are known in the eastern basin (Golani et al., 2006). The imperial blackfish S. ovalis is rarely observed along the Mediterranean coast of Turkey, where it was firstly recorded in 2010 from Iskenderun Bay (Ergüden et al., 2013) and collected afterwards from Antalya Bay, in 2013 (Filiz & Güzelaydın, 2014). Here we report a new occurrence of S. ovalis from the Mersin Bay, northeastern Mediterranean Sea.

On 16 April 2020, a young specimen was captured by a fisher using shrimp trammel nets at 13 m depth off Seyhan River (36.64°N, 35.10°E) and transferred to the

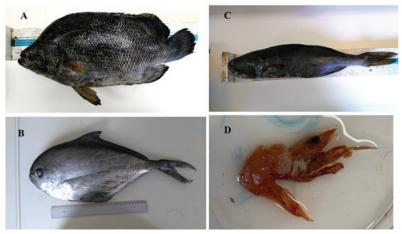


Fig. 19: Specimens of Lobotes surinamensis (A), Brama brama (B) and Centrolophus niger (C) caught off Plomari, Lesvos Island, northeastern Aegean Sea; (D) one of the four specimens of Brachycarpus biunguiculatus found in the stomach content of Pterois miles from Nisyros Island, Dodecanese Islands, southeastern Aegean Sea.




Fig. 20: A) Schedophilus ovalis from off Seyhan River, Mersin Bay, Turkey. B) Ranzania laevis from Tabarja, Beirut, Lebanon.

Cukurova University, Fisheries Faculty (CUSO001-20). The specimen was 17.5 cm in total length (TL), had a standard length (SL) of 14.5 cm and weight of 95.2 g (Fig. 20A). Description: coloration dark greenish without a specific pattern; body deep with a maximum body depth of 45 % SL; small spines on the preopercular margin; a single dorsal fin aligned before the insertion of pectoral fin, with easily distinguishable spines; length of dorsal spines gradually increased reaching the rayed portion; fin meristics were D VIII+31, A III+21, V I+5. The species S. ovalis can be separated from other Atlantic and Indo-Pacific centrolophid genera, Centrolophus and Icichthys by having a body depth higher than 35% SL, and from Hyperoglyphe and Psenopsis by having longer spines in the dorsal fin. The number of dorsal and anal spines and rays are characteristic of *S. ovalis* among other congeners (Haedrich, 1981; 1983). All descriptive characters of the specimen under study are in accordance with those given in previous records in the Mediterranean coast of Turkey (Ergüden et al., 2013; Filiz & Güzelaydın, 2014).

Ocean sunfishes (Actinopterygii, Molidae) is a family that consists of three genera and five species, most of which have a circumglobal distribution in the tropical and temperate seas. In the Mediterranean, two species are known: the ocean sunfish *Mola mola* (Linnaeus, 1758) and the slender sunfish, *Ranzania laevis* (Pennant, 1776), this last being rarely recorded from the Levant Basin (Golani *et al.*, 2006). It is only very recently that *R. laevis* was recorded again from the area, more specifically from the Iskenderun Bay, Turkey, in 2016 and 2018 (Yapıcı, 2019; Ergüden *et al.*, 2020). Here we provide an additional record for the Levant Basin and the first record of this species for Lebanon.

On 15 April 2020, an individual of slender sunfish was

found stranded on rocks in the vicinity of Tabarja, north of Beirut (approximate coordinates 34.00°N, 35.63°E). The individual was photographed and was released back to sea. Its photograph was sent to one of the authors (MB) (Fig. 20B). The TL was estimated to be approximately 90 cm. *Ranzania laevis* is the only species of its genus and can easily be distinguished from genus *Mola* by its more elongated body shape and from genus *Masturus* by a wider clavus, the caudal fin-like structure characteristic of Molidae. This oceanic epipelagic fish feeds on planktonic crustaceans, small fishes, jellyfishes and squids. Based on the previous, above mentioned, consecutive records within the last three years (Ergüden *et al.*, 2020; Yapıcı, 2019) and the present one, the slender sunfish occurrence could be increasing in the Levant Basin.

## 4.7 Genetic identification of the rare spotted dragonet *Callionymus maculatus* Rafinesque, 1810 from the eastern Mediterranean Basin

#### Nir STERN and Hadas LUBINEVSKY

Fishes of the family Callionymidae, with about 200 valid species worldwide (Fricke, 2002), are small-sized benthic species. In the Mediterranean Sea, these fish are represented by ten species, of which seven belong to the genus Callionymus (Seyhan et al., 2017). According to the last checklist made by Golani (2005), four species of Callionymus inhabit the Mediterranean coast of Israel, though only the alien invasive Callionymus filamentosus can be found in significant numbers, as bycatch of the local bottom trawl industry. The remaining three species, C. maculatus, C. pusillus, and C. risso, are extremely rare along the Israeli coast and absent from the neighbouring Lebanese coast, according to the recent checklist of Bariche & Fricke (2020). During the Israeli National Mediterranean monitoring project held on the 3rd of December 2017, two specimens of Callionymus with a total length (TL) of 50 and 54 mm, were obtained from a 140 m deep beam trawl sample in central Israeli coast (32.19833333°N, 34.79027778°E; Fig. 21).

After preservation in 80% ethanol, a muscle tissue was taken from one individual for genetic examinations. Following the extraction of total genomic DNA, the 'barcoding gene' COI mtDNA was amplified for taxonomic identification and comparisons. The final sequence was then uploaded to the online depository of BoLD system at www.v4.boldsystems.org under the BIM project (Biota of the Israeli Mediterranean) as BoLD Sample ID: BIM751-19. Genetic result identified it as C. maculatus, clustering within the Barcode Index Number (BIN BOLD: AAI6958) and displaying a range of 0.0-0.9% genetic divergence between 13 individuals that were previously collected from the North Sea and Atlantic Portuguese coasts. Unfortunately, the two specimens from this study were mistakenly discarded, thus no further morphological examinations were available for this report. Nevertheless, its genetic signature provided solid taxonomic confirmation for the existence of C. macula-



Fig. 21: C. maculatus, genetically identified and vouchered in online BoLD System as BIM751-19.

tus along the Israeli Mediterranean coast. The fact that the last specimen was collected from the Israeli coasts in 1960 (vouchered at the Hebrew University under voucher HUJF 8081) demonstrates its unique rarity and emphasizes the need for continuous monitoring, either by morphological and genetic tools, in order to authenticate and augment local species checklists.

#### Acknowledgements

Marzia Bo would like to thank Vasilis Gerovasileiou for his support during the editing process, Francesco Enrichetti for the help in the map creation, and all reviewers for sharing their time, knowledge, and expertise during the review process of all sub-sections of this Collective Article. Jordi Grinyó, Pere Puig and Meri Bilan would like to express gratitude to the crews of the R/V Sarmiento de Gamboa and the ROV Liropus 2000 for their dedication and help during ABRIC-1 cruise. The same authors also thank Ruth Durán who kindly provided the location map. Their studies presented in this Collective Article received funding from the Spanish Ministry of Science and Innovation (ABRIC Project, Ref. RTI2018-096434-B-I00). The study by Bo et al. was funded by EU-ENPI CBC MED 2007-2013, "Ecosystem conservation and sustainable artisanal fisheries in the Mediterranean basin" (ECOSAFIMED) (grant number ECOSAFIMED -II-B/2.1/1073). Deidun et al. would like to thank Alberto Campo (Levanzo), Francesco Demetrio and Vincenzo Castelli (Egadi Scuba Diving, Favignana) and Cheoma Frongia (S. Nicolò d'Arcidano, Oristano) who provided information and photos on the specimens under study. Mabruk et al. are grateful to the professional fishermen Riyadth Jarafh (Zuwarah) and Khalifa M. Abdulghader (Ra's Al Hilal) for providing information on Albunea carabus collection and sharing their photos. The study by Margherita Toma and Simonepietro Canese was conducted within project no. 327 MoBioMarCal (ISPRA) and financed by the Calabrian Regional Council for Environment. Jakov Dulčić thanks Stefano Claut for providing specimen of the white grouper and the Croatian Science Foundation (HRZZ) since the work presented in this Collective Article has been fully supported under the project IP-2016-06-5251. Valerio Sbragaglia is supported by a "Juan de la Cierva Incorporación" research fellowship (IJC2018-035389-I) granted by the Spanish Ministry of Science and Innovation. Gerovasileiou et al. acknowledge DEEPEASTMED, a collaboration project funded by HCMR and IUCN, for supporting the examination of the ROV video material and the HCMR projects Air-Force2003, DANAOS and CORALFISH for making the data collection possible even after so many years from their completion. The same authors also thank Maria del Mar Otero for her help and support. Konstantinos Tsiamis and Maria Salomidi wish to thank Yiannis Issaris for kindly providing the photos of Treptacantha squarrosa. Vasiliki Kousteni is deeply thankful to the anonymous fisherman for the immediate notification upon the shark's capture and for providing permission to access the landing site to validate this valuable scientific record. Ioannis Batjakas and Thodoros Kampouris are grateful to the professional fishermen Panagiotis Nanidis, Stratis Karantonis, Kostas Sakis and Simeon Kampesos for providing the specimens in view and sharing further information. Sinan Mavruk and Michel Bariche would like to express their appreciations to the fishermen Ali Kemal Kelebek and Sait Kökten for providing the specimen of Schedophilus ovalis and the citizen scientist Hussin Kordy for providing the photo of the stranded Ranzania laevis.

#### References

Abushaala, N.M., Shaibi, T., Howaege, H.M., 2014. The abundance and diversity of benthic crustaceans along the coastal zone of Western Libya. *Journal of Black Sea/Mediterranean Environment*, 20 (1), 33-45.

Addamo, A.M., Vertino, A., Stolarski, J., García-Jiménez, R., Taviani, M. et al., 2016. Merging scleractinian genera: the overwhelming genetic similarity between solitary Desmophyllum and colonial Lophelia. BMC Evolutionary Biology, 16 (1), 108.

Alongi, G., Catra, M., Cormaci, M., Furnari, G., 2002. Observations on *Cystoseira squarrosa* De Notaris (Fucophyceae, Fucales), a rare and little known Mediterranean species, and its typification. *Botanica Marina*, 45, 530-535.

Angeletti, L., Taviani, M., Canese, S., Foglini, F., Mastrototaro, F. et al., 2014. New deep-water cnidarian sites in the southern Adriatic Sea. Mediterranean Marine Science, 15 (2), 263-273.

Appolloni, M., Smeriglio, C., Amati, B., Lugliè, L., Nofroni, I. et al., 2018. Catalogue of the primary types of marine molluscan taxa described by Tommaso Allery Di Maria,

- Marquis of Monterosato, deposited in the Museo Civico di Zoologia, Roma. *Zootaxa*, 4477 (1), 1-138.
- Bakran-Petricioli, T., Vacelet, J., Zibrowius, H., Petricioli, D., Chevaldonné, P. et al., 2007. New data on the distribution of the 'deep-sea' sponges Asbestopluma hypogea and Oopsacas minuta in the Mediterranean Sea. Marine Ecology, 28 (1), 10-23.
- Bariche, M., Fricke, R., 2020. The marine ichthyofauna of Lebanon: an annotated checklist, history, biogeography, and conservation status. *Zootaxa*, 4775 (1), 1-157.
- Bauchot, M-L., 1987. Poissons osseux. p. 761-1530. In: Fiches FAO d'identification des espèces pour les besoins de la pêche (Révision 1). Méditerranée et Mer Noire. Zone de pêche 37. Vertébrées, Volume 2. Fischer, W., Bauchot, M-L., Schneider, M. (Eds). FAO, Rome.
- Bello, G., 2018. Documented records of *Gaidropsarus granti* (Osteichthyes: Lotidae) in the Adriatic Sea and review of its Mediterranean occurrences: is it a native fish or a newly established one? *Acta Adriatica*, 59 (1), 111-122.
- Betti, F., Bava, S., Cattaneo-Vietti, R., 2017. Composition and seasonality of a heterobranch assemblage in a sublittoral, unconsolidated, wave-disturbed community in the Mediterranean Sea. *Journal of Molluscan Studies*, 83, 325-332.
- Bianchi, C.N., Azzola, A., Bertolino, M., Betti, F., Bo, M. et al., 2019. Consequences of the marine climate and ecosystem shift of the 1980-1990s on the Ligurian Sea biodiversity (NW Mediterranean). The European Zoological Journal, 86, 458-487.
- Bianchi, C.N., Morri, C., 2000. Marine biodiversity of the Mediterranean Sea: situation, problems and prospects for future research. *Marine Pollution Bulletin*, 40, 367-376.
- Bo, M., Canese, S., Bavestrello, G., 2014. Discovering Mediterranean black coral forests: *Parantipathes larix* (Anthozoa: Hexacorallia) in the Tuscan Archipelago, Italy. *Italian Journal of Zoology*, 81, 112-125.
- Capapé, C., Guélorget, O., Barrull, J., Mate, I., Hemida, F. et al., 2003. Records of the bluntnose sixgill shark, Hexanchus griseus (Bonnaterre, 1788) (Chondrichthyes: Hexanchidae) in the Mediterranean Sea: a historical survey. Annales: Series Historia Naturalis, 13 (2), 157-166.
- Carpine, C., Grasshoff, M., 1975. Les gorgonaires de la Méditerranée. Bulletin de l'Institut Océanographique, 71, 1-140.
- Castriota, L., Agamennone, F., Sunseri, G., 2005. The mollusc community associated with maerl beds of Ustica Island (Tyrrhenian Sea). Cahiers de Biologie Marine, 46, 289-297.
- Castriota, L., Falautano, M., Battaglia, P., Maraventano, G., Prazzi, E. et al., 2017. First record of *Physalia physalis* in the Pelagie Islands (Strait of Sicily) and additional records in the Strait of Messina. *Cahiers de Biologie Marine*, 58, 1-4.
- Cattaneo-Vietti, R., 2018. Structural changes in Mediterranean marine communities: lessons from the Ligurian Sea. Rendiconti Lincei. Scienze Fisiche e Naturali, 29, 515-524.
- Cerrano, C., Danovaro, R., Gambi, C., Pusceddu, A., Riva, A. et al., 2010. Gold coral (Savalia savaglia) and gorgonian forests enhance benthic biodiversity and ecosystem functioning in the mesophotic zone. Biodiversity and Conservation, 19, 153-167.
- Cervera, J.L., Calado, G., Gavaia, C., Malaquias, M.A., Templado, J. et al., 2004. An annotated and updated checklist of

- the opisthobranchs (Mollusca: Gastropoda) from Spain and Portugal (including islands and archipelagos). *Boletín del Instituto Espanol de Oceanografia*, 20, 5-111.
- Chaari, M., Boudaya, L., Gancitano, S., Gancitano, V., Fiorentino, F. et al., 2014. First information on biology of the needlefish *Tylosurus acus imperialis* (Belonidae) off the Tunisian coast (Central Mediterranean). *Cybium*, 38, 273-278.
- Chevaldonné, P., Pérez, T., Crouzet, J.M., Bay-Nouailhat, W., Bay-Nouailhat, A. et al., 2015. Unexpected records of 'deep-sea' carnivorous sponges Asbestopluma hypogea in the shallow NE Atlantic shed light on new conservation issues. Marine Ecology, 36 (3), 475-484.
- Chimienti, G., Aguilar, R., Gebruk, A.V., Mastrototaro, F. 2019a. Distribution and swimming ability of the deep-sea holothuroid *Penilpidia ludwigi* (Holothuroidea: Elasipodida: Elpidiidae). *Marine Biodiversity*, 49 (5), 2369-2380.
- Chimienti, G., Bo, M., Taviani, M., Mastrototaro, F., 2019b. Occurrence and Biogeography of Mediterranean Cold-Water Corals. p. 213-243. In: Mediterranean Cold-Water Corals: Past, Present and Future, Coral Reefs of the World, Volume 9. Orejas, C., Jiménez, C. (Eds). Springer International Publishing.
- Chu, J.W., Reiswig, H.M., 2014. Mechanisms of propagule release in the carnivorous sponge *Asbestopluma occidentalis*. *Invertebrate Biology*, 133 (2), 109-120.
- Çinar, M.E., Yokeş, M.B., Açik, S., Bakir, A.K., 2014. Checklist of Cnidaria and Ctenophora from the coasts of Turkey. *Turkish Journal of Zoology*, 38, 677-697.
- Clark, A.M., Downey, M., 1992. Starfishes of the Atlantic. An illustrated key. Chapman and Hall, London, 820 pp.
- Coll, M., Piroddi, C., Steenbeek, J., Kaschner, K., Lasram, F.B.R. et al., 2010. The biodiversity of the Mediterranean Sea: estimates, patterns, and threats. PLoS ONE, 5 (8), e11842.
- Colosi, G., 1923. Crostacei decapodi della Cirenaica. *Comitato Talassografico Italiano, Memoria*, 104, 11 pp.
- Compagno, L.J.V., 1984. FAO Species Catalogue. Vol. 4. Sharks of the world. An annotated and illustrated catalogue of shark species known to date. Part 1 Hexanchiformes to Lamniformes. Food and Agriculture Organization (FAO), FAO Fisheries Synopsis, 125 (4/1), 249 pp.
- Crocetta, F., Rismondo, S., 2009. Haliotis mykonosensis Owen, Hanavan & Hall, 2001 in the Procida Island (Gulf of Naples) and in the Central Mediterranean Sea, with notes on the Mediterranean HALIOTIDAE. Mediterranean Marine Science, 10 (2), 139-144.
- Danovaro, R., Corinaldesi, C., Dell'Anno, A., Snelgrove, P. V.R., 2017. The deep-sea under global change. *Current Biology*, 27, 461-465.
- Danovaro, R., Corinaldesi, C., D'Onghia, G., Galil, B., Gambi, C. et al., 2010. Deep-sea biodiversity in the Mediterranean Sea: the known, the unknown, and the unknowable. PLoS ONE, 5 (8), e11832.
- Danovaro, R., Snelgrove, P.V.R., Tyler, P., 2014. Challenging the paradigms of deep-sea ecology. *Trends in Ecology & Evolution*, 29, 465-475.
- Deidun, A., 2010. Notes on the recent occurrence of uncommon pelagic "jellyfish" species in Maltese coastal waters. *Naturalista Siciliano*, IV, XXXIV (3-4), 375-384.
- Đođo, Z., Antolović, N., Dulčić, J., 2016. New record of white

- grouper *Epinephelus aeneus* (Osteichthyes: Serranidae) in Croatian Adriatic waters. *Annales: Series Historia Naturalis*, 1, 37-40.
- Dulčić, J., Tutman, P., Ćaleta, M., 2006. Northernmost occurrence of the white grouper, *Epinephelus aeneus* (Perciformes: Serranidae), in the Mediterranean area. *Acta Ichthyologica et Piscatoria*, 36, 73-75.
- Durrieu de Madron, X., Guieu, C., Sempéré, R., Conan, P., Cossa, D. et al., 2011. Marine ecosystems' responses to climatic and anthropogenic forcings in the Mediterranean. Progress in Oceanography, 91 (2), 97-166.
- Ebert, D.A., 1986. Biological aspects of the sixgill shark, *Hexanchus griseus*. *Copeia*, 1, 131-135.
- Edmunds, M., 2015. Opisthobranchiate Mollusca from Ghana: Flabellinidae, Piseinotecidae, Eubranchidae & Embletoniidae. *Journal of Conchology*, 42, 105-124.
- Enrichetti, F., Bavestrello, G., Coppari, M., Betti, F., Bo, M., 2018. Placogorgia coronata first documented record in Italian waters: Use of trawl bycatch to unveil vulnerable deep-sea ecosystems. Aquatic Conservation: Marine and Freshwater Ecosystems, 28, 1123-1138.
- Ergüden, D., Gürlek, M., Ergüden, S.A., Ayas, D., Altun, A., 2020. Presence of *Ranzania laevis* (Pennant, 1776) in Iskenderun Bay, Turkey. *Thalassas: An International Jour*nal of Marine Sciences, 36 (1), 231-237.
- Ergüden, D., Yaglioglu, D., Turan, C., 2013. Occurrence of Schedophilus ovalis (Cuvier, 1833) (Osteichthyes: Centrolophidae) in the North-Eastern Mediterranean, Turkey. Journal of Applied Ichthyology, 29 (1), 260-262.
- Evans, J., Knittweis, L., Aguilar, R., Alvarez, H., Borg, J.A. et al., 2016. On the occurrence of Coronaster briareus (Echinodermata, Forcipulatida, Asteriidae) in the Mediterranean Sea. Marine Biodiversity, 48 (3), 1381-1390.
- FAO, 2009. International guidelines for the management of deep-sea fisheries in the high seas. FAO, Rome, Italy, 73 pp.
- Filiz, H., Güzelaydın, G., 2014. New additional record of Imperial blackfish, Schedophilus ovalis (Cuvier, 1833) in the Turkish Mediterranean Coast. Journal of Selçuk University Natural and Applied Science, 2, 742-746.
- Fricke, R., 2002. Annotated checklist of the dragonet families Callionymidae and Draconettidae (Teleostei: Callionymoidei), with comments on callionymid fish classification. Stuttgarter Beiträge zur Naturkunde Series A (Biology), 645, 1-103.
- Froese, F., Pauly, D., 2020. Fish Base. http://www.fishbase.org (Accessed 24 May 2020)
- Galil, B., Zenetos, A., 2002. A sea change Exotics in the Eastern Mediterranean Sea. p. 325-336. In: Invasive aquatic species of Europe. Distribution, impact and management. Leppäkoski, E., Gollasch, S., Olenin, S. (Eds). Springer, Dordrecht.
- Geiger, D.L., Owen, B., 2012. Abalone: world-wide Haliotidae. ConchBooks, Hackenheim, 361 pp.
- Gerovasileiou, V., Akyol, O., Al-Hosne D.Z., Alshikh Rasheed, R., Ataç, E. et al., 2020. New records of rare species in the Mediterranean Sea (May 2020). Mediterranean Marine Science, 21 (2), 340-359.
- Gerovasileiou, V., Chintiroglou, C., Vafidis, D., Koutsoubas, D., Sini, M. et al., 2015. Census of biodiversity in marine caves of the eastern Mediterranean Sea. Mediterranean

- Marine Science, 16 (1), 245-265.
- Glamuzina, B., Tutman, P., Geffen, J.A., Kožul, V., Skaramuca, B., 2000. First record of white grouper, *Epinephelus aene-us* (Serranidae) in the south eastern Adriatic. *Cybium*, 24, 306-308.
- Golani, D., 2005. Checklist of the Mediterranean fishes of Israel. *Zootaxa*, 947 (1), 1-90.
- Golani, D., Oztürk, B. Başusta, N., 2006. The Fishes of the Eastern Mediterranean. Turkish Marine Research Foundation, Istanbul, Turkey, 260 pp.
- Gori, A., Bavestrello, G., Grinyó, J., Dominguez-Carrió, C., Ambroso, S. et al., 2017. Animal forests in deep coastal bottoms and continental shelf of the Mediterranean Sea. p. 207-233. In: Marine Animal Forests: the ecology of benthic biodiversity hotspots. Rossi, S. (Ed). Springer International Publishing.
- Haedrich, R.L., 1981. Centrolophidae. p. 313-324. In: FAO Species Identification Sheets for Fishery Purposes, Eastern Central Atlantic; Fishing Areas 34-47 (in part). Fischer, W., Bianchi, G., Scott, W.B. (Eds). FAO, Ottawa, Canada.
- Haedrich, R.L., 1983. Centrolophidae. p. 1-6. In: FAO Species Identification Sheets for Fishery Purposes, Western Indian Ocean; Fishing Area 51. Fischer, W., Bianchi, G., Scott, W.B. (Eds), FAO, Ottawa, Canada.
- Hebbeln, D., Wienberg, C., Beuck, L., Freiwald, A., Wintersteller, P., 2009. Report and preliminary results of RV PO-SEIDON Cruise POS 385 "Cold-Water Corals of the Alboran Sea (western Mediterranean Sea)", Faro Toulon, May 29 June 16, 2009. Berichte aus dem Fachbereich Geowissenschaften der Universität Bremen, No. 273. Bremen University, Bremen, 79 pp.
- Holthuis, L.B., 1987. Stomatopodes. Crevettes. Homards, langoustines, langoustes et cigales. Vrais crabes. p. 179-367.
  In: Fiches FAO d'identification des espèces pour les besoins de la pêche. (Révision 1). Méditerranée et mer Noire.
  Zone de pêche 37. Volume I. Végétaux et Invertébrés. Fischer, W., Bauchot, M.-L., Schneider, M. (Eds), FAO, Rome.
- Imsiridou, A., Minos, G., Kokokiris, L., Alexandrou, M., Kyriakidou, M. et al., (2016). Genetic and phenotypic identification of *Tylosurus acus imperialis* in Thermaikos Gulf, North Aegean Sea. Cahiers de Biologie Marine, 57, 9-15.
- Kampouris, T.E., Kouloumperis, V., Batjakas, I.E., 2018. First documented record of the palaemonid shrimp *Brachy-carpus biunguiculatus* (Lucas, 1846) from Aegean Sea, Greece. *Spixiana*, 41 (2), 188.
- Kondylatos, G., Crocetta, F., Corsini-Foka, M., Froglia, C., 2020. Crustacea Decapoda from the Rhodes Island Area (Eastern Mediterranean): New Records and an Updated Checklist. *Diversity*, 12, 246.
- Lejeusne, C., Chevaldonné, P., Pergent-Martini, C., Boudouresque, C.F., Pérez, T., 2010. Climate change effects on a miniature ocean: the highly diverse, highly impacted Mediterranean Sea. *Trends in Ecology & Evolution*, 25, 250-260.
- Levin, N., Coll, M., Fraschetti, S., Gal, G., Giakoumi, S. et al., 2014. Biodiversity data requirements for systematic conservation planning in the Mediterranean Sea. Marine Ecology Progress Series, 508, 261-281.
- Lipej, L., Mavrič, B., Bonaca, M.O., 2009. Recent changes in the Adriatic fish fauna-experiences from Slovenia. *Varstvo narave*, 22, 91-96.

- López Correa, M., Freiwald, A., Hall-Spencer, J., Taviani, M., 2005. Distribution and habitats of *Acesta excavata* (Bivalvia: Limidae) with new data on its shell ultrastructure. p. 173-205. In: *Cold-water corals and ecosystems*. Freiwald, A., Roberts, J.M. (Eds). Springer, Berlin, Heidelberg.
- Maccagno, T.P., 1939. Contributo alla conoscenza dei crostacei della Tripolitania. Bollettino dei Musei di Zoologia e di Anatomia Comparata della Reale Università di Torino, 47 (108), 437-452.
- Mah, C.L., 2020. World Asteroidea Database http://www.marinespecies.org/asteroidea (Accessed 03 July 2020)
- Mancusi, C., Baino, R., Fortuna, C., De Sola, L., Morey, G. et al., 2020. MEDLEM database, a data collection on large Elasmobranchs in the Mediterranean and Black seas. Mediterranean Marine Science, 21 (2), 276-288.
- Matarrese, A., 2010. Echinodermata. Biologia Marina Mediterranea, 17 (S1), 619-624.
- Minasidis, V., Doumpas, N., Kleitou, P., Spryridopoulou, R.N.A. et al. 2020. Additional records of Tripletail Lobotes surinamensis (Bloch, 1790), from the Eastern Mediterranean. Thalassas: An International Journal of Marine Sciences, 1-7.
- MolluscaBase eds., 2020. *MolluscaBase*. http://www.molluscabase. (Accessed 28 May 2020)
- Narayanaswamy, B.E., Coll, M., Danovaro, R., Davidson, K., Ojaveer, H. et al., 2013. Synthesis of knowledge on marine biodiversity in European seas: from census to sustainable management. PLoS ONE, 8 (3), e58909.
- Nikolsky, G.V., 1976. *The Ecology of Fishes*. Academic Press, New York – London.
- Okuno, J., Osawa, M., 1994. First Record of a Palaemonid Shrimp, *Brachycarpus biunguiculatus* (Lucas, 1846) from Japan. *Proceedings of the Japanese Society of Systematic Zoology*, 50, 13-19.
- Orellana, S., Hernández, M., Sansón, M., 2019. Diversity of Cystoseira sensu lato (Fucales, Phaeophyceae) in the eastern Atlantic and Mediterranean based on morphological and DNA evidence, including Carpodesmia gen. emend. and Treptacantha gen. emend. European Journal of Phycology, 54 (3), 447-465.
- Otero, M., Numa, C., Bo, M., Orejas, C., Garrabou, J. et al., 2017. Overview of the conservation status of Mediterranean anthozoans. IUCN, Malaga, Spain, 73 pp.
- Otero, M., Serena F., Gerovasileiou, V., Barone, M., Bo, M. et al. (2019). Identification guide of vulnerable species incidentally caught in Mediterranean fisheries. IUCN, Malaga, Spain, 204 pp.
- Owen, B., 2013. Notes on the correct taxonomic status of Haliotis rugosa Lamarck, 1822, and Haliotis pustulata Reeve, 1846, with description of a new subspecies from Rodrigues Island, Mascarene Islands, Indian Ocean (Mollusca: Vetigastropoda: Haliotidae). Zootaxa, 3646 (2), 189-193.
- Papaconstantinou, C., 2014. Fauna Graeciae. An updated checklist of the fishes in the Hellenic Seas, Monographs on Marine Sciences. HCMR, Athens, 340 pp.
- Prieto, L., Macías, D., Peliz, A., Ruiz, J., 2015. Portuguese Man-of-War (*Physalia physalis*) in the Mediterranean: A permanent invasion or a casual appearance? *Scientific Reports*, 5, 11545.
- Quinzán, M., Castro, J., Marín, M., Costas, G., Monserrat, S. et

- al., 2016. Unveiling the influence of the environment on the migration pattern of the Atlantic pomfret (*Brama brama*) in North-eastern Atlantic waters. *Fisheries Oceanography*, 25 (6), 610-623.
- Raitsos, D.E., Beaugrand, G., Georgopoulos, D., Zenetos, A., Pancucci-Papadopoulou, A.M. et al., 2010. Global climate change amplifies the entry of tropical species into the Eastern Mediterranean Sea. Limnology and Oceanography, 55 (4), 1478-1484.
- Riesgo, A., Taylor, C., Leys, S.P., 2007. Reproduction in a carnivorous sponge: the significance of the absence of an aquiferous system to the sponge body plan. *Evolution & Development*, 9 (6), 618-631.
- Rueda, J.L., Urra, J., Aguilar, R., Angeletti, L., Bo, M. et al., 2019. Cold-Water Coral Associated Fauna in the Mediterranean Sea and Adjacent Areas. p. 295-333. In: Mediterranean Cold-Water Corals: Past, Present and Future. Orejas, C., Jiménez, C. (Eds). Springer, Cham.
- Sartoretto, S., Zibrowius, H., 2018. Notes on new records of living Scleractinia and Gorgonaria between 1700 and 2200 m depth in the western Mediterranean Sea. *Marine Biodiversity*, 48, 689-694.
- Sbragaglia, V., Cerri, J., Bolognini, L., Dragicevic, B., Dulcic, J. et al., 2020. Local ecological knowledge of recreational fishers reveals different meridionalization dynamics of two Mediterranean subregions. Marine Ecology Progress Series, 634, 147-157.
- Schmekel, R.L., Portmann, A., 1982. Opisthobranchia des Mittelmeeres, Nudibranchia und Saccoglossa. *Fauna e flora del Golfo di Napoli, monografia della Stazione Zoologica di Napoli*, 40, 410 pp.
- Seyhan, D., Irmak, E. Fricke, R., 2017. Diplogrammus randalli (Pisces: Callionymidae), a new Lessepsian migrant recorded from the Mediterranean Sea. Mediterranean Marine Science, 18 (1), 1-3.
- Shakman, E. Eteayb K., Taboni I., Ben Abdalha A., 2019. Status of marine alien species along the Libyan coast. *Journal of Black Sea/Mediterranean Environment*, 25 (2), 188-209.
- Sinniger, F., Pawlowski, J., Harii, S., Gooday, A.J., Yamamoto, H. et al., 2016. Worldwide analysis of sedimentary DNA reveals major gaps in taxonomic knowledge of deep-sea benthos. Frontiers in Marine Science, 3, 92.
- Spinelli, A., Castriota, L., 2019. Additional records of the Grant's rockling, *Gaidropsarus granti* (Actinopterygii: Gadiformes: Lotidae), from the Ionian Sea. *Acta Adriatica*, 60 (1), 87-90.
- Taskin, E., Öztürk, M., Kurt, O., Öztürk, M., 2008. The checklist of the marine algae of Turkey. Ecem Kirtasiye, Manisa, Turkey, 87 pp.
- Taviani, M., Vertino, A., Angeletti, L., Montagna, P., Remia, A., 2019a. Palaoecology of the Mediterranean Cold Water Corals p. 15-30. In: Mediterranean Cold-Water Corals: Past, Present and Future, Orejas, C., Jiménez, C. (Eds.). Springer, Cham.
- Taviani, M., Angeletti, L., Cardone, F., Montagna, P., Danovaro, R., 2019b. A unique and threatened deep water coral-bivalve biotope new to the Mediterranean Sea offshore the Naples megalopolis. *Scientific Reports*, 9 (1), 1-12.
- Tiralongo, F., Messina, G., Coco, S., Lombardo, B.M., 2018. On the presence of a well-established population of *Lobo*-

- tes surinamensis (Bloch, 1790) in the central Mediterranean Sea. Annales: Series Historia Naturalis, 28 (1), 31-34.
- Tsiamis, K., Panayotidis, P., Economou-Amilli, A., Katsaros, C., 2013. Seaweeds of the Greek coasts. I. Phaeophyceae. Mediterranean Marine Science, 14 (1), 141-157.
- UNEP-PAM-RAC/SPA. 2012. Protocol concerning specially protected areas and biological diversity in the Mediterranean. Annex II. List of endangered or threatened species. Paris, 7 pp.
- Vacelet, J., Boury-Esnault, N., 1996. A new species of carnivorous sponge (Demospongiae: Cladorhizidae) from a Mediterranean cave. Bulletin de l'Institut Royal des Sciences Naturelles de Belgique (Biologie), 66, 109-115.
- Vella, N., Vella, A., 2017. Population genetics of the deep-sea

- bluntnose sixgill shark, *Hexanchus griseus*, revealing spatial genetic heterogeneity. *Marine Genomics*, 36, 25-32.
- Yapıcı, S., 2019. New and additional records of rare fish species from the Anatolian coasts of Turkey. Mugla Journal of Science and Technology, 5 (1), 13-16.
- Zava, B., Insacco, G., Corsini-Foka, M., 2019. Additional findings of *Albunea carabus* (Linnaeus, 1758) (Decapoda, Anomura, Hippoidea) in Italian waters. *Acta Adriatica*, 60 (1), 91-98.
- Zorica, B., Čikeš Keč, V., Pallaoro, A., Zanki, K., Brzulja, G. et al., 2016. First record of agujon needlefish, Tylosurus acus imperialis (Rafinesque, 1810) (Osteichthyes: Belonidae) in the Croatian part of the Adriatic Sea. Acta Adriatica, 57 (1), 183-186.